

Directions, Strategies, Actions

Part B4 builds on the Objectives outlines earlier in this Report, and provides a series of Strategies and Actions, to guide the implementation of the recommendations which form this Urban Design Framework. The initiatives explained below correspond closely to the Precinct Plans above.

It is recognized that achieving the outcomes detailed in this section of the Urban Design Framework are influenced by a number of external constraints. The implementation of the actions will therefore be phased accordingly over the short, medium and longer terms.

DIRECTION 01: Integrating Horsham North

Direction 01

Re-integrating Horsham North with wider Horsham and reducing the barrier effect created by the railway line

Rationale

A key outcome for this project and associated works is to reduce the separation and isolation of Horsham North, caused primarily by the barrier effect of the railway line and perceptions of Horsham North being 'other' or 'outside' Horsham itself

Re-integration can facilitate improved access to wider Horsham and its facilities and services, for Horsham North residents, especially for pedestrians and cyclists, as well as encouraging increased activity in Horsham North.

This can also reduce the prevailing negative perception of Horsham North, making it an integral part of Horsham.

Strategy 1.1: Improve existing pedestrian/cycle connections across the railway (see Precincts 03 & 04) Purpose/intent:

The existing connections across the railway corridor are of very poor guality, in terms of accessibility, safety, amenity and appearance. In order to encourage their use and facilitate increased accessibility and movement between Horsham North and central Horsham, it is vital that these crossings are improved.

Action 1.1-A

Redevelop or replace both existing pedestrian underpasses, to improve pedestrian access. Council will explore with Department of Transport Planning and Local Infrastructure (and other relevant authorities) the means to provide rail crossings that will provide accessible (Disability Discrimination Act compliant) crossing points within Horsham North. The existing underpasses are located approximately on alignment with Albert Street and Wawunna Road. In both cases there is the opportunity to create a crossing which provides wide, straight, visible and 'open' pedestrian access. The new or redeveloped crossings should create opportunities for public art, along with carefully designed lighting, signage and landscaping.

Of the two existing links, the Albert Street underpass is considered a priority, as it is located closer to key movement routes and existing and proposed facilities in Horsham North.

Action 1.1-B

Identify opportunities for a new/extended pedestrian walkway attached to the existing road bridge.

The existing Kalkee Road overpass provides for limited pedestrian space and poor amenity. There may be opportunity to widen the pedestrian space and to provide additional separation from vehicular traffic on the bridge, through a 'clip-on'-type bridge extension.

Constraints to this potential include structural considerations, construction cost and DDA considerations (Disability Discrimination Act). That is, the existing bridge gradients may be too steep to provide DDA-compliant pedestrian access.

This is proposed to be a medium term action.

Action 1.1-C Develop Kalkee Road and Edith Street as "Connection Corridors" or "green ways"

These two roads currently provide connections across the railway line, via a road bridge and level crossing respectively. The approach here is to reinforce the streets with existing connections across to central Horsham.

These Connection Corridors should incorporate treatments such as:

- Signage (pedestrian and cycle focussed)
- Consistent, improved street tree planting
- lanes)
- New pavement treatments to footpaths
- with bus stops
- New lighting, with pedestrian focus

These treatments should extend well beyond Horsham North, into central Horsham, to signify continuity and 'stitching together'. These streets are intended to become the key 'safe routes' with highest pedestrian amenity and accessibility, as well as a focus for enhanced public transport and cycling facilities.

Primary "green way" connector routes: Kalkee Road, between Edith Street and Western Highway (somewhere

- near CBD)
- across railway line)
- St intersection)

Secondary "Green ways" (lower priority)

- Lynott Street

This is proposed to be a short term action.

- New, demarcated cycle lanes (preferably physically separated from traffic

Regular rest/meeting points, with shelter and seating, these may coincide

Linked to existing and proposed bicycle and pedestrian networks.

Edith Street, between Kalkee Road and the Wimmera River (somewhere

Albert Street, between Rasmussen Road and Searle Street (McPherson

Hazel Street, between Kalkee Road and Dimbola Road/Western Highway

B: Urban Design Framework Horsham North Urban Design Framework Part



Strategy 1.2: Create new pedestrian connections across the railway (see Precinct 04)

Purpose/intent:

Additional connections across the railway corridor will provide increased accessibility and further reduced the railway's barrier effect, while also providing new, contemporary crossings which will be safer and more comfortable for pedestrians and cyclists.

Action 1.2-A

Investigate opportunities for a new pedestrian and cycle link across the railway corridor at Albert Street to McPherson Street.

This may take the form of a new pedestrian level crossing (if allowable under current legislation) or a new footbridge or new/redeveloped underpass. New mixed-use development around this connection should be encouraged, to help to activate the area and increase safety. See also Action 1.1-A above.

This is proposed to be a medium term action.

Strategy 1.3: Encourage redevelopment of underutilised sites

Purpose/intent:

Underutilised or vacant land and disused buildings can be a visual blight in the urban environment, and create gaps in streetscapes and urban areas which lack activity or opportunities for visual interaction. Horsham North contains numerous underutilised sites, particularly in the industrial area alongside the railway corridor.

Well-designed redevelopment of these sites can enhance streetscape conditions, safety, activity levels and the general appearance of the urban environment.

Action 1.3-A

Encourage the re-use and redevelopment of underutilised or unoccupied land close to the railway corridor, for recreation purposes, community purposes, residential purposes and a range of appropriately scaled commercial activities that will support those uses.

Redevelopment of underutilised land close to the railway corridor will reduce the barrier effect of this area in separating Horsham North from the remainder of Horsham, filling in gaps with new activity.

New development should enhance streetscape conditions, and encourage activation of the public realm, and seek to 'infill' the available land close to the railway line, to reduce the 'gap' between Horsham North and central Horsham.

This is proposed to be a short term action.

Strategy 1.4: Establish a new Children's/Community Hub close to Dudley Cornell Reserve, to support redevelopment of this area as the focus for Horsham North (see Precinct 04) Purpose/intent:

The planned Community Hub development is discussed in detail in Direction 4, below. It is proposed that this development, incorporating a new primary school for Horsham North and other community/children's health facilities, be located close to Dudley Cornell Reserve, where it can become part of focal point for Horsham North, and assist in creating a new identity for the area.

Action 1.4-A

Develop a children's community Cornell Reserve) incorporating is to Horsham's existing and proper including additional and improve The new hub building can, in this we focus for Horsham North, and pronew focal point for Horsham north further in sections 2 and 4, below.

This is proposed to be a short to medium term action.



B4

Develop a children's community hub building (adjacent to Dudley Cornell Reserve) incorporating improved pedestrian and bicycle links to Horsham's existing and proposed pedestrian and cycle network, including additional and improved access across the railway line.

The new hub building can, in this way, start the process of creating a new focus for Horsham North, and provides a nucleus for the formation of the new focal point for Horsham north. The areas adjacent the Hub is discussed further in sections 2 and 4, below.

DIRECTION 02: Improving the Urban Environment

Direction 02

Improving the urban environment

Rationale

Physical improvements to the public realm (streetscapes, public places, open space) can help to enhance the image and perception of an urban area, and instil local pride amongst residents. These improvements also have a functional aspect, allowing easier movement, increased safety and greater amenity and comfort. Horsham North's public realm areas require significant upgrades, in terms of functionality and appearance.



Existing entry to Dudley Cornell Reserve

Strategy 2.1: Improve the accessibility, safety and edge conditions of Dudley Cornell Reserve (see Precinct 02) Purpose/intent:

The safety and amenity of public spaces is greatly enhanced by active frontages in surrounding development. That is, buildings which face directly onto the space, allowing passive surveillance and visual interaction between the public and private realms. This creates a sense of activity and movement around the public space, and reduces 'hidden' areas or corners which can attract unsociable behaviour.

Dudley Cornell Reserve is a highly utilised and valued community recreation asset, located centrally within Horsham North, comprising two sports ovals and a central access roadway and sports pavilion. However the safety, amenity and sense of activity within this Reserve is constrained by its edge conditions, which primarily comprise back fences to adjoining houses fronting onto surrounding streets. The Reserve is 'hemmed in' by surrounding houses.

Action 2.1-A

Encourage infill redevelopment and reconfiguration around Dudley Cornell Reserve to increase access and the extent of active frontage to the open space, without reducing the functionality of the open space There is an opportunity for new infill residential development (townhouses or similar) around some edges of Dudley Cornell Reserve, to help activate the edges of the open space and create a safer public environment. This would occur particularly in the undefined area of open space south of the smaller oval, which is currently the site of safety/crime issues.

This new development could be implemented to varying extents, depending on the availability of private residential land, but the extent of required land acquisition is small for the significant benefit of 'opening up' the reserve to the surrounding urban area, and encouraging through-movement within the Reserve. This will allow the Dudley Cornell Reserve to play a more central, important role in the local area.

This is proposed to be a medium term action.

Action 2.1-B

Encourage existing houses which 'back onto' the Reserve to adopt lower height/visually transparent fences of the Reserve boundary, to facilitate increased passive surveillance of the Reserve area. Apply a standard to improve the visual appearance of fences abutting the Reserve.

Fences which facilitate a stronger visual connection between private property and public open space, while maintaining appropriate levels of privacy and security, can help to enhance safety and the feeling of 'connectedness' between those in the park and the surrounding houses. Increased visual permeability will allow residents adjoining the Reserve to take 'ownership' and pride in the park, helping to maintain safety and an increased sense of activity. In addition work with relevant property owners to develop standards that will constrain fencing types considering height, colour, construction method and other factors affecting the appearance of the fences visible from the park.

Action 2.1-C

Encourage redevelopment of commercial sites north of Dudley Cornell Reserve.

The land north of the Reserve occupied by GWMWater, VicRoads and AH Plant Hire, provide a strong opportunity for potential redevelopment for a neighbourhood activity centre and residential development, with additional open space provision. This development would benefit from main road frontage to Kalkee Road, and immediate proximity to the Reserve, forming an integrated, mixed-use hub located centrally within Horsham North.

This is proposed to be a medium term action.

Part B: Urban Design Framework Horsham North Urban Design Framework

B4

Strategy 2.2: Encourage infill development on prominent, underutilised sites (see Precincts 03 & 04)

Purpose/intent:

As discussed in Action 1.3A above, redevelopment of underutilised land close to the railway corridor will reduce the barrier effect of this area in separating Horsham North from the remainder of Horsham, filling in gaps with new activity.

Action 2.2-A

Identify and investigate underutilised industrial/commercial sites, particularly those close to the railway corridor and the former CMI foundry site.

Identify sites which are currently vacant or underutilised in the urban area. Investigate site conditions relevant to potential re-use of the land, including:

- Land ownership and lease arrangements
- Existing buildings
- Ground contamination
- Interfaces with adjoining properties

This is proposed to be a short term action.

Action 2.2-B

Develop incentives to encourage redevelopment of land close to the railway corridor in Horsham North

Encouraging commercial and mixed-use development in Horsham North, particularly in the short-term, may require incentives such as tax initiatives or planning benefits, in order to 'kick start' redevelopment and business activity in the area.

This is proposed to be a short term action.

Action 2.2-C

Ensure that new development responds to principles of good urban design, as described throughout this framework, to maximise benefits to the urban structure and public realm quality.

It is vital that new development responds positively to the public realm, and contributes to an enhanced urban environment in Horsham North. Establishing effective and appropriate place-based design guidelines will provide a clear basis to guide development.

This is proposed to be a short term action.

Action 2.2-D

Work with owners of gateway sites to develop strategies to improve the appearance of these sites.

Investigate the possibility of removing some of the derelict buildings and planting trees and shrubs, modifying the fencing or other means of improving the appearance of these sites.



Proposed streetscape improvements - New bus shelters and bicycle lanes





Proposed redevelopment of parkland with enhanced edge conditions

B4

Proposed redevelopment of Dudley Cornell Reserve with active edges

Strategy 2.3: Enhance edge conditions to planned landscape/recreation corridor [CMI reserve] (see Precinct 05)

Purpose/intent:

A landscape plan has been prepared, and implementation commenced, for the landscape corridor at the east end of Horsham North, known as CMI Reserve. Implementation to date includes a new playground, and community vegetable garden.

This landscape plan is strongly supported, but the outcomes could be strengthened by improvements to the edge conditions of the landscape area. The existing conditions are dominated by back fences to adjoining houses, making the space feel isolated, guiet, disconnected and unsafe. Through targeted redevelopment, these edges may be improved to facilitate passive surveillance and active, open edges to a valuable community open space asset.

Action 2.3-A

Encourage new street connections to provide a more integrated movement network and higher levels of accessibility and permeability.

A new street link from the existing entry to the CMI Reserve car park into the existing residential area will run through the southern part of the landscaped corridor, but will provide an active movement link and strong connection into residential areas, integrating the open space with the development area.

This is proposed to be a long term action.

Action 2.3-B

Encourage redevelopment of existing residential properties which 'back onto' the landscape corridor, at the appropriate time.

If circumstances (ownership, condition) allow redevelopment of some or all of these properties, new development should provide for 'dual aspect' residential buildings, which face both the street and the landscape reserve.

This is proposed to be a medium term action.

Action 2.3-C

Continue implementation of the planned landscape area within the CMI Reserve, including community facilities, vegetable gardens, planting and play areas.

The established plan should continue implementation to provide a high quality recreational and productive asset for the community.

This is proposed to be a short term action.

Action 2.3D

Encourage existing houses which 'back onto' the foundry park to adopt lower height/visually transparent fences of the Reserve boundary, to facilitate increased passive surveillance of the Reserve area. Apply a standard to improve the visual appearance of fences abutting the park. Fences which facilitate a stronger visual connection between private property and public open space, while maintaining appropriate levels of privacy and security, can help to enhance safety and the feeling of 'connectedness' between those in the park and the surrounding houses. Increased visual permeability will allow residents adjoining the Reserve to take 'ownership' and pride in the park, helping to maintain safety and an increased sense of activity. In addition work with relevant property owners to develop standards that will constrain fencing types considering height, colour, construction method and other factors affecting the appearance of the fences visible from the park.

Strategy 2.4: Streetscape improvements Purpose/intent:

As discussed above, the urban environment in Horsham North would benefit from physical improvements, including streetscape beautification, lighting and signage, pavement repairs and other initiatives. These improvements will help to enhance local pride and sense of belonging and 'ownership' of the area, but can be guite modest in scale and cost.

Action 2.4-A

Establish an ongoing program of streetscape improvements across the urban area of Horsham North.

A planned, ongoing program of streetscape improvements across the area will demonstrate a continual process of upgrades and expenditure, and a commitment to 'bringing the area up to speed' with other parts of Horsham.

This program should include street planting, pavements, lighting and signage, and other street furniture, designed for visual consistency, quality and durability. Key connection routes should be prioritised, as discussed in Direction 3 below.

Action 2.4-B

Ensure that maintenance and repairs are carried out in an organised and rapid manner, in response to any damage Any physical improvements should be accompanied by an effective, 'immediate response' maintenance program, to ensure that any damage is quickly repaired. This demonstrates a commitment to maintaining quality and protecting community assets, and to defeating any efforts at wilful damage.

New fixtures such as street furniture and lighting should be selected for durability and to minimise maintenance requirements.

This is proposed to be a short term/ongoing action.

B: Urban Design Framework Horsham North Urban Design Framework Part

DIRECTION 03: Improving Accessibility

Direction 03

Improving accessibility

Rationale

Accessibility has been identified as a key issue for the Horsham North community, including movement within Horsham North, and to other parts of Horsham and beyond. Conditions for walking and cycling are generally quite poor, and public transport services are limited, with unsatisfactory facilities and bus stops.

The provision of effective transport alternatives to the private car is vital for Horsham North, because of relatively low car ownership rates, and the need to facilitate more sustainable travel.

Further, the relatively short distances within Horsham North, and to central Horsham, and the flat landscape and wide streets with generally low traffic volumes, provide an ideal base for encouraging walking and cycling in the urban area.

Strategy 3.1: Identify key routes for pedestrian and bicycle movement, and enhance the amenity, safety and appearance of these routes

Purpose/intent:

The identification, enhancement and promotion of key "green way" routes along Kalkee Road, Edith Street and Albert Street, with improved conditions for safe and comfortable walking and cycling, will focus people movement to these routes, which will further enhance the sense of safety and activity. These routes will contribute to the effective re-integration of Horsham North with central Horsham.

Action 3.1-A

Develop and promote 'green ways' on Kalkee Road, Edith Street and Albert Street

The 'green way' concept relates to both sustainable travel (emphasising walking and cycling, as well as public transport), and a green environment, through new street trees, landscaping and water sensitive urban design (WSUD).

Kalkee Road, Edith Street and Albert Street are identified as key north-south and east-west connectors, with sufficient width to accommodate high-quality streetscape improvements including pedestrian and cycling infrastructure.

Further, these 'green way' streetscape treatments should extend across the railway line beyond Horsham North, to emphasise continuity and integration across Horsham. New/modified bus routes should also focus on these streets.

This is proposed to be a medium term action.

Action 3.1-B

wide local streets.

routes.

This is proposed to be a medium term action.





B4

Incorporate traffic calming devices to these "green way" streets and other key routes, to limit speeding and 'hoon driving' on the straight,

Initiatives such as kerb outstands, road narrowing, raised pedestrian crossings and alternate paving treatments should be incorporated as traffic calming devices, particularly focussing on key pedestrian and cycle connector

Strategy 3.2: Install bicycle lanes on local streets Purpose/intent:

Horsham North's wide streets, grid-based street network, low traffic volumes and flat terrain, as well as the relatively short distances, provide ideal conditions for local cycling access. The provision of demarcated cycle lanes on a range of streets will provide for safer cycling, while also helping to promote cycling as a legitimate transport option.

Action 3.2-A

Install separate, 'Copenhagen-style' bicycle lanes on key routes, including Kalkee Road, Edith Street and Albert Street.

A 'Copenhagen-style' bicycle lane is physically separated from vehicular traffic by a level change (kerb) and on-street parking areas, so is located adjacent to the footpath, and clearly marked for cyclist use. These lanes may be two-way on one side of the road, or one way on each side of the road.

This approach represents 'best practice' in on-road cycle lanes, and should be implemented as part of the "green ways" program on Kalkee Road, Edith Street and Albert Street.

This is proposed to be a medium term action.

Action 3.2-B

Install demarcated cycle lanes on other local streets

Simple 'painted white line' bicycle lanes can be installed on local streets easily and at low cost, and will provide a demarcated space on the street for cyclists.

This is proposed to be a short term action.

Action 3.2-C

Encourage local cycling through Council-run events and programs

Events such as "Ride to School/Work Day", "Car-free days" and organised local/regional bike rides, and programs such as bike giveaways or free repairs, will encourage cycling as a recreational pursuit, and help residents to 'discover' the potential for cycling to school, work, shops etc.

This is proposed to be a short term action.

Strategy 3.3: Improve footpath conditions Purpose/intent:

The poor condition of footpaths in Horsham North has been identified as a key issue affecting accessibility and the perception of the area. Encouraging and facilitating walking as a transport mode will require the short-term improvement of streetscape conditions, with pedestrians as the priority.

Action 3.3-A

Implement footpath pavement repairs as part of an ongoing streetscape improvement program, focussing on key routes and priority locations. Repair or replace footpaths along major local streets where required. Widen footpaths where possible, to encourage social walking. Ensure consistency of materials and finishes.

This is proposed to be a short term/ongoing action.

Action 3.3-B

Establish an ongoing footpath maintenance program, to rapidly address ongoing issues or damage.

Ensure required maintenance is carried out in a timely, responsive manner, and contributes to the wider improvement program.

This is proposed to be a short term/ongoing action.

Action 3.3-C

Improve the pedestrian path network on local streets

Narrowing the side local streets by formalising the on-street parking spaces, providing on-road cycle lanes and intermittent kerb outstands for narrower pedestrian crossing points, will help to improve conditions for walking and crossing streets. Also consider new zebra crossings at key locations, such as near the planned Community Hub.

This is proposed to be a short term action.



Example existing conditions



Strategy 3.4: Improve public transport connections to Horsham CBD and community facilities Purpose/intent:

As discussed above, accessibility has been identified as a key issue for the Horsham North community, and the provision of effective transport alternatives to the private car is vital. Current public transport (bus) services and facilities in Horsham North are inadequate. Bus timetables are limited to weekday periods (not weekends or evenings) and services are infrequent.

Action 3.4-A

Review existing local bus services, with a view to implementing improvements, including routes, timetables, destinations, patronage and cost.

Identify existing shortfalls and issues with current services, and develop approaches to improvement.

This is proposed to be a short term action.

Action 3.4-B

Improve bus services and facilities for Horsham North Implement improvements to services and facilities, including:

- Subsidised/free travel for seniors, concession holders and/or unemployed (as appropriate)
- Increased service frequency (minimum 30 minutes frequency)
- Expanded service hours, including early mornings, evenings and weekends, to support commuter travel and social activity
- Improved bus stop facilities, including seating, shelter and lighting, giving priority to key routes such as Kalkee Rd and Edith St
- Improved routes, to key destinations (supermarkets, library, city centre, sport and recreation facilities)

Also consider introducing a daily/weekly 'shuttle bus' that stops at key community facilities (supermarket, church, hospital etc).

This is proposed to be a short term action.

Action 3.4-C


Improve the Rail Station environment Improve the railway/Station interface by upgrading car park areas, signage and landscaping. Prioritise pedestrian/cycle links to/from the Station.

This is proposed to be a medium term action.

Action 3.4-D

Advocate for the re-activation of rail links to other towns Currently the only passenger rail service stopping at Horsham is the Melbourne-Adelaide overland route. V/Line trains from Melbourne only extend to Ararat. It is suggested that opportunities to re-activate V/Line rail services to Horsham be investigated and implemented. When the railway line is realigned ensure that provision is made for passenger services to continue to Horsham.

This is proposed to be a short term action.



Existing conditions along Lynott St near level crossing



B4

Proposed 'Safe-Places' along Lynott St

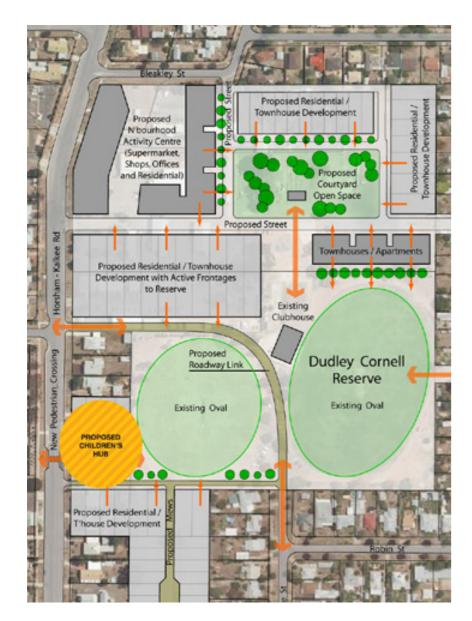
DIRECTION 04: Creating a Community Focus or 'Heart'

Direction 04

Creating a community focus or 'heart'

Rationale

Horsham Rural City Council, in conjunction with the Department of Education and Early Childhood Development (DEECD), is in the early stages of planning for a new Community Hub development, comprising redeveloped/relocated primary school for Horsham North, and other children's services and facilities.



Strategy 4.1: Deliver a new Children's/Community Hub development, comprising primary school, care services, MCH etc, as a focus for the Horsham North community (see Precincts 02 & 04)

Purpose/intent:

As the major new facility currently being planned for Horsham North, it is vital that the new Children's/Community Hub delivers excellent outcomes for the urban area, helping to generate activity, safety, pride, identity and 'sense of place' in Horsham North.

It is envisaged that this Hub will become a civic/community focus, forming a new 'heart' for this part of Horsham. In an area of serious disadvantage, isolation and long term neglect, the message of this development is, in many ways, as important as the function.

Action 4.1-A

Plan the Children's/Community Hub as a vehicle for local area regeneration.

The provision of new facilities, with high quality design and maintenance, can create a community 'heart' or central focus, which signals a new start for Horsham North, and a new commitment to quality, service provision, safety and sustainable growth in the area. The Hub could provide a broad range of services and activities, to assist with 'grassroots' regeneration activities in the area.

By locating the Children's/Community Hub adjacent Dudley Cornell Reserve, it is possible for the development to become the impetus that starts the process of reinvestment in the area. The Hub will become a key attractor for the area, and the co-location of services and other new developments in the vicinity will assist in creating the new heart of the community. As show in the concept drawings, potential exists for private development of new facilities and housing to leverage off of this new facility.

This is proposed to be a short term action.

Action 4.1-B

Design the Hub as a highly visible 'beacon' and landmark. To contribute effectively to broader urban regeneration, and to become a new civic 'heart' for Horsham North, the Hub should be located and designed to be highly prominent and visible in the urban area, 'standing out from the crowd'. A new, contemporary and well-designed development will attract the full spectrum of community members to utilise the facilities.

This is proposed to be a short term action.

Action 4.1-C

Integrate other uses within the Hub, such as a commercial café, community action centre, meeting rooms, community kitchen, playground and outdoor urban plaza. A diverse mixture of uses within the Hub will help it to become a civic 'heart', attracting the full range of community members to use the facilities, and broadening its role from just an educational facility, to a vibrant, enjoyable urban centre of activity.

Land to the north of Dudley Cornell Reserve may also benefit from the increased activity levels generated by the construction of the Children's/ Community Hub. This land may be developed for a range of commercial and residential uses that will further improve the role of this area as the new focus for Horsham North.

This is proposed to be a medium term action.

Framework North Urban Design Framework Urban Design Horsham 1 ... Part



DIRECTION 05: Place Making

Strategy 5.1: Turn the existing Rail Corridor into a gathering place for the Horsham community. (see Precincts 03 & 04) **Purpose/intent:**

This key area will become the key focus point for Horsham North and wider Horsham. Through considered urban design, siting, configuration, and a range of new activities and uses, the area will become an effective vehicle for the re-integration and urban renewal of Horsham North. The area now occupied by the rail line and its freight handling and other associated uses will be transformed into a place to go for recreation, socialising, and community activities. These activities will be supported by a range of new uses to be introduced to the area, which may include café, bicycle hire, a Men's Shed, BBQ and picnic areas, and other business that would support the role of the area as a place to gather. The area may also include some small scale medium density housing.

Action 5.1-A

Create a public open space area along the existing rail corridor, including the existing freight handling area, that includes areas for active and passive recreation opportunities for all times of the year, adds to Horsham's network of pedestrian and cycling path, potential for new residential development, and appropriately scaled commercial development that will support these new activities.

As the rail corridor currently has the barrier effect of separating Horsham North from the remainder of the city, turning it into an area that attracts and engages people, allows for easy and pleasant movement through and across the area, and provides linkages with other areas of the city, will help to revitalise this area, filling in a prominent gap in the urban fabric. The creation of this place should signal a positive change in Horsham North, and 'bridge the divide'.

Key considerations for development of an activity place on railway land include:

- · Potential land contamination, from previous or adjoining land uses
- Dangerous pollution from nearby land uses
- Noise and vibration from passing trains and adjoining land uses
- Safety and accessibility, regarding adjoining roads and railway lines
- Requirement to purchase or lease land, probably from VicTrack
- Relocation of the rail line
- Managing potential conflicts between the proposed new activities and the rail line in the intervening period
- Integrating residential and complementary commercial activity within the redeveloped area

Some of these issues will require site investigations during the early project planning phase, to determine an appropriate site. Others can be addressed through effective architectural design.

Key benefits from creating an activity place in the railway corridor include: • Forming a positive, new gateway gesture at a key entry point to Horsham

- North
- Horsham
- Visibility from central Horsham, inviting visitation, activity and exploration Opportunity to incorporate new and enhanced pedestrian connections using the railway corridor
 - town
 - new people oriented area.

This is proposed to be a long term action.

Action 5.1-B

Instigate an effective project development process, with a Project Manager and skilled and experienced team.

- High quality construction

This is proposed to be a short term action.

Accessibility from across Horsham North, and from other parts of

- Bringing people towards central Horsham, becoming more a part of the
- · Increasing amenity of adjoining streets, through new frontages onto a
- Improving the image and perception of Horsham North, through a
 - prominent, contemporary development at a highly visible location
- Improving access to open space for a large area of the city
- Creating a major east west pedestrian and cycle connection for the
 - northern area of the city (once the rail line has been removed).

- The project process should incorporate the following key stages:
- Site investigations and confirmation
- Briefing and determination of requirements for long-term sustainability
- Urban Design siting and configuration of buildings, including entries,
 - frontages, connections and open spaces
- Detailed design and documentation

Action 5.1-C

Ensure that the design of the various components of the area are appropriate to the place, its purpose and context.

The redevelopment of the area must deliver on a range of strategic initiatives that make best use of the land and its locality. The redeveloped rail corridor must create an area which:

- Is highly visible from the north and south
- Is accessible from the north and south
- Can be open to the east and west once the rail line is removed
- Is open and welcoming, not concealed or hidden away
- Has a substantial, positive, active frontage to major roads/streets
- Has significant potential for future expansion
- Incorporates enhanced pedestrian crossings over the railway corridor
- Makes a strong, positive statement to visitors/residents on arrival in Horsham North – about a forward looking, changing place and community
- Creates a place that caters to the needs and aspirations of the community

This is proposed to be a medium term action.



Existing conditions along Edith St near level crossing



Proposed 'Safe-Places' along Edith St

Part B: Urban Design Framework Horsham North Urban Design Framework



DIRECTION 06: Improving Safety in the Public Realm

Direction 06

Improving safety in the public realm

Rationale

Safety in the public realm in Horsham North has been identified as a primary issue, affecting local residents' health, accessibility, sense of isolation, life opportunities and choices regarding school, work and social activity.

Many or most of the initiatives in this UDF are aimed at increasing levels of safety in streets and spaces, through direct or indirect initiatives, but there are opportunities for specific initiatives to demonstrate a commitment to facilitating safe movement for residents.

Strategy 6.1: Create "Safe Places" for meeting and waiting Purpose/intent:

Issues with safety in the public realm, and the difficulty of accessing facilities in other parts of Horsham, suggest the need for 'meeting points' or facilities where residents can meet together, or wait for public transport, in a safe environment.

Action 6.1-A

Create a series of "Safe Places"

These Safe Places should be carefully designed with CPTED (Crime Prevention Through Environmental Design) principles and latest technologies, and may comprise:

- Sheltered space and seating
- Effective lighting
- Emergency on-call security system / CCTV
- High levels of visibility and visual openness
- Public transport information
- Regular monitoring and maintenance
- Direct overlooking from nearby houses and other buildings .

These should be located at key intersections and streets, for easy access from a local residential catchment, and direct proximity to transport services.

This is proposed to be a short term action.

Action 6.1-B

Encourage local 'ownership' and protection of Safe Places

There may be opportunity to encourage key local residents to take 'ownership' and care of these new facilities, if located close to their homes, as an approach to community-based responsibility and supporting local pride of place.

This is proposed to be a short term action.

Action 6.1-C

Encourage pedestrian movement to focus on key routes in the short term, to concentrate activity and movement The identified "green way" connector routes of Kalkee Road, Edith Street and Albert Street should be promoted as key pedestrian movement spines, which link into all other streets. In this way, pedestrian activity can be concentrated on these streets, to increase safety levels here.

This is proposed to be a short term action.

Strategy 6.2: Activate key edges to streets and open spaces, and increase activity levels on local streets Purpose/intent:

Active edges to streets and spaces are created by buildings with visible entries and frontage windows, allowing 'eyes on the street' or passive surveillance, and visual interaction between the public realm and internal spaces. This condition increases the presence of other people, and so helps to increase perceived and actual safety.

Action 6.2-A

Ensure all new development has a positive impact on the public realm

Ensure that new development provides positive frontages to the public realm, to encourage passive surveillance and visual interaction. This may be achieved through prominent, visual entries, large windows at ground floor level, and other design devices to make internal activity visible from the public realm.

This is proposed to be a short term/ongoing action.

Action 6.2-B

Encourage medium-density residential development within the established urban area of Horsham North

Increased residential development and local resident population will result in increased activity levels, and therefore greater safety levels. More people make a place feel busier, more vibrant, and safer.

New residential development should focus on established urban areas, rather than urban expansion necessarily, to 'fill the gaps' and concentrate activity in a defined area, supporting walkable access.

This is proposed to be a short term/ongoing action.

Strategy 6.3: Provide high-quality, contemporary youthfocussed facilities in Horsham North Purpose/intent:

The provision of youth-focussed facilities or other youth-specific recreation opportunities, demonstrates a commitment to and respect for young people in the local area, and may result in a safer public environment (less boredom, vandalism, anti-social behaviour, resulting from increased opportunities for social behaviour).

In other locations, such as the new youth space in Geelong, an investment of a high quality facility in a prominent, valuable location, has been responded to by respect and care for the facilities by the young people using them. This type of contemporary facility can provide opportunities for physical exercise, social interaction, performance, events and gatherings, and a positive place for young people to 'hang out'.

Action 6.3-A

Expand the role of the North Gym facility on the current Primary School site, as a contemporary fitness facility, with associated running tracks and other outdoor facilities.

Expand the role of the North Gym facility on the current Primary School site, as a contemporary fitness facility, with associated running tracks and other outdoor facilities.

By developing a contemporary recreation facility which appeals to young people, and provides a range of services and recreational opportunities, the health of local youth may be improved.

This is proposed to be a short term/ongoing action.

Action 6.3-B

Investigate the potential to develop a youth recreation space / skate facility in Horsham North

A new youth-focussed facility should be located close to one of the identified "green way" connector routes (Kalkee Road, Edith Street and Albert Street), and should be prominent and highly visible. Further, the design and location must be demonstrably inclusive, and in a location which is integrated with all other activities.

This is proposed to be a short term action.

Horsham North Urban Design Framework



Part B: Urban Design Framework

51

DIRECTION 07: Improving the 'Image' and Perception of Horsham North

Direction 07

Improving the 'image' and perception of Horsham North

Rationale

Horsham North's negative image and perceptions of Horsham North as a poor, unsafe place that should be avoided, is recognised as a primary issue affecting its future development. Achieving positive change in the image and perception of this area is therefore a key outcome for the implementation of this project, and is vital to achieve effective and sustainable urban renewal.

Strategy 7.1: Identify and develop a new strategic role for Horsham North, as a vehicle for urban renewal **Purpose/intent:**

What will Horsham North become?

Identifying an agreed Vision and future role for Horsham North will provide a strong basis for change, towards an ultimate goal. This vision and strategic role should encompass economic, social, cultural and environmental considerations, in response to local opportunities, and should provide a clear 'driver' for change in the area. It should seek to answer:

Action 7.1-A

Officially 'remove' the title Horsham North, replaced by simply "Horsham", or: identify a new name for Horsham North.

An official name change can signify broader changes and new directions. A new name may be based on historic/cultural references, or could be a more modest change, such as "New Horsham" (like New Gisborne, or the New Gorbals, UK). Extensive and effective community participation should inform and drive this process.

This is proposed to be a short term action.

Action 7.1-B

Develop a bold, forward-thinking and 'big' vision for the future of this part of Horsham

Through effective and comprehensive community consultation, in Horsham North and other areas of Horsham, as well as other consultation and strategic planning, a Vision should be developed, to guide future development and confirming what this urban area will become in the future. Community support and 'buy in' is essential, as is thinking big.

The aims established for the Horsham Community Action Centre (HCAC) are strongly supported. These are:

- Address issues of service fragmentation
- Enhance the strengths of the Horsham North community
- Enhance capacity to attract outreach services
- Enable sharing of infrastructure / resources
- Provide a community focal point
- Provide opportunities for sustained service provision of education, training, well-being and safety
- Build the skills, knowledge and capacity of community members
- Provide a welcoming and supportive and non threatening meeting place; and
- Enhance the links between Horsham North and the broader community

Many of these aims are inherent in the Directions, Strategies and Actions set out in this Urban Design Framework Report.

This is proposed to be a short term action.

Action 7.1-C

towards the Vision

An effective Vision must be accompanied by an appropriate implementation strategy, providing a clear 'road map' to achieving the preferred future for the area. This strategy should commence with immediate, short-term initiatives and progress to longer term actions.

Plan. The numerous Actions fall under the following themes:

- Horsham North 'A great place to Play'
- Horsham North 'A great place to Work'

Again, the contents of this UDF reflect these Themes.

However, this UDF also takes a longer-term view, and envisions more substantial change and development, while maintaining the valued characteristics and community strengths which characterise Horsham North today, and continuing to respond to the established themes (above) for community action.

This is proposed to be a short term action.

Develop a series of Actions or "Terms of Reference" to guide progress

The residents of Horsham North have established an outline for the next few years, describing the preferred future for the area, in the form of an Action

- Horsham North 'A great place to Live'
- Horsham North 'A great place to Learn'
- Horsham North 'A great place for Families'
- Horsham North 'A place that is friendly to the Environment'

Strategy 7.2: Promote/publicise the new role within Horsham and beyond

Purpose/intent:

Communication is key to changing perceptions of a place. Notifying residents across Horsham and beyond of the new direction and changes underway will begin to change residents' image of Horsham North, and may help to mobilise 'on the ground' support for key initiatives

Action 7.2-A

Design, create and distribute newsletters, emails, website and other publicity materials on a regular basis, to communicate and promote the changes taking place in Horsham North.

This communication activity must take place within Horsham North, and across wider Horsham and nearby locations. Recent reference examples include:

Canvey Island, near London, UK http://www.canveycomesalive.co.uk/

This is proposed to be a short term/ongoing action.

Action 7.2-B

Conduct events and announcements to communicate the changes underway in Horsham North

Events and gathering in Horsham north can become vehicles to signal and communicate the area's new role and position in the town and wider region.

This is proposed to be a short term/ongoing action.

Horsham North Urban Design Framework

B: Urban Design Framework



Part

53

DIRECTION 08: Generating Economic Activity in Horsham North

Direction 08

Generating economic development in Horsham North

Rationale

Horsham North accommodates some business activity in the southern areas close to the railway line. This area, however, will likely undergo a great deal of change in the level of business activity when the existing rail freight and logistics activities move to the newly created Wimmera Intermodal Freight Terminal Precinct (WIFTP). There is also a limited amount of local convenience shopping available in the area.

The potential exists to create a new mixed use commercial and residential precinct adjoin the Children's/Community hub adjacent Dudley Cornell Reserve. Development of this nature will assist in increasing the activity levels in this new focal point for Horsham North.

Economic development can bring multiple benefits to an urban area, including improved access to shopping for food and other goods, employment opportunities, meeting and social interaction, and enjoyment. Increased business activity will make the area more active, vibrant and busy, creating a better 'feel' in the area.

Strategy 8.1: Reinvestment and Employment Action 8.1-A

Create a Mixed Use commercial and residential area north of Dudley Cornell Reserve and the Children's Hub.

To further establish the Dudley Cornell Reserve area as the new focal point for Horsham North, the establishment of new commercial centre to service the neighbourhood, along with opportunity for medium density housing fronting onto the reserve should be pursued. This new development should provide an active frontage to the reserve, as well as integrate with the proposed Children's Hub.

This is proposed to be a medium term action.

Action 8.1-B

Identify opportunities for retail to support the function of the redeveloped rail corridor.

The redeveloped rail corridor will become a focus of social, cultural and recreational activity for the whole Horsham community. This new role will be supported by subordinate commercial activity that will service that function, such as café, bicycle hire, BBQ and picnic areas, and other business that would support the role of the area as a place to gather.

This is proposed to be a medium to long term action.

Action 8.1-C

Encourage businesses to (re)locate in Horsham North.

New business activity will provide several benefits to Horsham North, including a more diverse, developed urban area, local employment and training opportunities, increased activity levels, and spin-off benefits for other businesses, such as shops and cafes.

This is proposed to be a medium term/ongoing action.

Action 8.1-D

Encourage the rezoning and redevelopment of current and former industrial areas within the urban area of Horsham North, especially along the railway corridor. Existing industrial areas add to the barrier condition and separation between Horsham North and other parts of Horsham. These areas also blight the visual landscape, and leave gaps in the urban fabric or an otherwise predominantly residential area. Rezoning and redevelopment will address this issue, and lead to a new 'frontage' for Horsham.

positive frontages.

Encourage new clean, advanced industries (such as energy technology or clean production/manufacturing) to locate in existing industrial areas.

This is proposed to be a short term action.

Strategy 8.2: Retail

Action 8.2-A

This is proposed to be a short term action.

Action 8.2-B on Kalkee Road.

This is proposed to be a medium term action.

Action 8.2-C

frontage to Kalkee Road.

This is proposed to be a medium term action.

Ensure all new development addresses/improves streetscapes through

Council to investigate the feasibility of a new retail based development (local activity centre) in Horsham North focused on convenience based shopping, or preferably a supermarket (possibly small size)

Encourage the development of a small-scale retail convenience centre

Encourage an activity centre (retail/commercial) development on the current VicRoads/GWM Water/AH Plant Hire sites, with the primary

Action 8.2-D

Encourage existing activities and events to locate in Horsham North Key events on Horsham's calendar can be used as vehicles for re-integration, by encouraging these events to locate partly or fully within Horsham North, bringing people into the area, and demonstrating support for the area.

Existing Horsham events such as Farmers' Markets, annual celebrations and community gatherings should be located within the Horsham north area, perhaps temporarily, to help to bring people into this area, and to introduce the changes underway. Events and communal gatherings can help give places a new image, encouraging residents to view the places differently.

A range of community programs that are currently delivered throughout Horsham should be encouraged to take place in Horsham North, and the redeveloped rail corridor.

This is proposed to be a short term/ongoing action.


Action 8.2-E

Develop new events for Horsham North and wider Horsham, which focus on and celebrate ongoing changes in the area

Programming for events, gatherings and entertainment and is an important aspect of public space design and management, as well as communicating a new image and role for a place. In terms of this UDF, events could be programmed for the Dudley Cornell Reserve, current Primary School site (when the school is relocated) or by closing off key streets temporarily.

Another highly successful event can be a "Ride to Work/School Day" or "Carfree Day", where residents are encouraged to try cycling, walking, running and recreation, through temporary limitations on car traffic. This helps to introduce people to other transport options, and in this case, to new "green way" connector routes or new streetscapes and bicycle lanes.

This is proposed to be a short term/ongoing action.



Proposed shared path along Rasmussen Rd

Strategy 7.3: Residential Action 8.3-A

Encourage/facilitate new infill residential development within the urban area of Horsham North

Infill development should be encouraged, as it will lead to a more vibrant, active and diverse urban area. Infill development should be located especially where it can provide a benefit to exiting streets and open spaces, through enhanced active frontages, passive surveillance opportunities, and improved appearance and amenity.

This is proposed to be a medium term action.

Action 8.3-B

Encourage/facilitate new residential development north-east of the existing Horsham north area and south of Rasmussen Road While new development on this currently vacant land can bring several benefits, as discussed above, such as increasing the population 'critical mass' and helping to improving the image of the area, development here may also further limit potential for infill development/consolidation within the established urban area, which can also bring many benefits.

The release of land for residential development should be carefully managed on a Horsham-wide basis. However, from an urban design point of view, it is suggested that infill development, if it can be made financially viable, is likely to bring greater benefit to the Horsham North area, than further, low-density development and dispersal.

This is proposed to be a medium term action.

B: Urban Design Framework Horsham North Urban Design Framework Part



DIRECTION 09: Improving Health and Recreation Opportunities

Direction 09

Improving health and recreation opportunities

Rationale

The community and stakeholder consultation process for this study identified various issues and concerns regarding health and physical activity in Horsham North. The current lack of local health facilities and services has been well documented, and is being addressed through other processes.

The combination of limited accessibility, safety issues and poor quality walking paths, limited residents' opportunities to engage in walking on local streets. Financial and transport constraints further limited access to recreational facilities, such as Horsham's aquatic centre and skate park.

The increased provision of local, accessible and free of charge recreational activities can provide great opportunities for encouraging physical activity and improved health, social interaction, youth-focussed and family-based recreation.

Strategy 9.1: Encourage new health facilities and services in Horsham North

Purpose/intent:

There are no dedicated health facilities currently located in Horsham North. Accessing facilities in other parts of Horsham can be difficult and challenging for some residents. Therefore new facilities within Horsham North should be encouraged, and should be co-located with other facilities, such as retail shops, community facilities (such as the children's hub) or education spaces.

Action 9.1-A

Encourage medical practitioners and/or health services to (re)locate in Horsham North, through planning or other incentives.

The location of health facilities within the local Horsham North area will provide increased accessibility to services, while contributing to a more established urban area, making it feel less isolated and neglected. Co-locating new medical facilities with other commercial or community spaces provides opportunities for residents to make multi-purpose trips to an activity centre, while also increasing activity around key locations in the area.

This is proposed to be a medium to long term action.

Action 9.1-B

Ensure that the Children's Hub has the capacity to host visiting medical specialists.

This is proposed to be a medium term action.

Strategy 9.2: Increase opportunities for active and passive recreation (see Precinct 01) Purpose/intent:

recreation.

Increased physical activity and health brings many other benefits, improving energy, confidence, productivity and happiness.

Action 9.2-A recreation space

Developing the site as a passive recreation space would include the existing North Gym, along with new walking/jogging trails, outdoor exercise equipment, and passive open spaces.

This is proposed to be a long term action.

The increased provision of local, accessible and free of charge recreational activities can provide great opportunities for encouraging physical activity and improved health, social interaction, youth-focussed and family-based

Redevelop the existing Horsham North Primary School site as a passive

The planned relocation/redevelopment of the Horsham North Primary School will provide an opportunity for new uses of the current site.

Action 9.2-B

Establish a new Shared Path connection alongside Rasmussen Road, linking the primary school site to the entrance to Police Paddocks. This initiative provides a tangible and accessible connection between the urban area of Horsham North, and the significant recreation/conservation asset of Police Paddocks, creating an integrated 'hub' for passive recreation, and creating a strong link between the urban area and the Police Paddocks, especially for pedestrians and cyclists.

This is proposed to be a short term action.

Action 9.2-C

Establish new on-road cycling lanes/paths and improved footpaths. New and improved street-based infrastructure will encourage increased

walking and cycling, for recreation, access to local facilities, and travel to school and work. Infrastructure can greatly assist in establishing alternative modes as serious transport options.

This is proposed to be a short term action.

Action 9.2-D

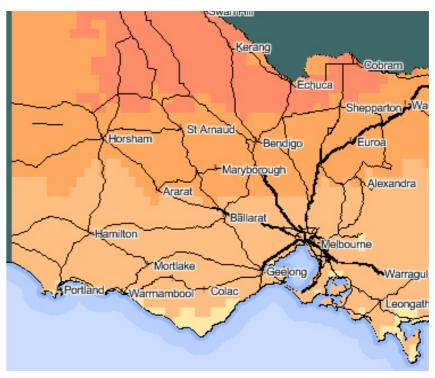
Encourage the re-use and redevelopment of underutilised or unoccupied land close to the railway corridor, for recreation purposes, community purposes, residential purposes and a range of appropriately scaled commercial activities that will support those uses.

Redevelopment of underutilised land close to the railway corridor will reduce the barrier effect of this area in separating Horsham North from the remainder of Horsham, filling in gaps with new activity.

New development should enhance streetscape conditions, and encourage activation of the public realm, and seek to 'infill' the available land close to the railway line, to reduce the 'gap' between Horsham North and central Horsham.

This is proposed to be a medium to long term action.





Solar Map of Victoria. Source: Sustainability Victoria

B: Urban Design Framework Horsham North Urban Design Framework Part



57

DIRECTION 10: Working Towards a Zero Emissions Neighbourhood

Direction 10

Working towards a Zero Emissions Neighbourhood

Rationale

One avenue for achieving the objectives of Direction 6 'Improving the Image and Perception of Horsham North', including creating a new strategic 'role' for the area, is to incorporate the principles of sustainable urban design as a foundation for urban improvements and future development. Horsham North presents numerous potentials for becoming a leading, innovative sustainable town or 'demonstration project', including initiatives in Renewable Energy Generation, Sustainable Transport, Localised Food Production and 'Green-Collar' Employment.

Whilst these opportunities provide a substantial foundation for the long-term development of Horsham North as a sustainable neighbourhood, in the shortterm, they may inform the basis of an application to the Sustainability Victoria 'Zero Emission Neighbourhoods' (ZEN) Grants and Assistance Program. Whilst such a program would be adjunct to the long-term goals of achieving sustainable environmental, social and economic outcomes for Horsham North, a successful application would provide the 'seed funding' necessary to kick-start key initiatives, such as electricity co-generation, tri-generation and/ or third-pipe recycled water reticulation.

Therefore this Direction provides a series of strategic directions for working towards a leading, innovative, sustainable urban area in Horsham North and beyond. This approach is posited as an ideal, topical and locally-relevant potential new strategic role for the area.

The development of Horsham North as a demonstration 'Eco-Town' could encompass a broad range of urban regeneration initiatives, across environmental, economic and social categories, such as:

- Low-cost energy, through local production
- Expanded community agriculture, and education around healthy eating and sustainable farming
- Employment and job training, in high-technology industries
- Focus on sustainable, affordable transport
- Utilising local climate conditions to generate clean energy

Strategy 10.1: Sustainable Transport

Purpose/intent:

The development and encouragement of sustainable transport in Horsham north can provide several benefits, as follows:

- Reducing carbon emissions by providing attractive alternatives to car transport
- Reducing transportation costs for local residents
- Improving physical health outcomes
- Increased safety for pedestrians and cyclists
- Improved streetscape design and guality
- Potential to reduce 'hoon' driving through traffic calming

Action 10.1-A

Cycling infrastructure

Plan and implement a comprehensive bicycle network for Horsham North and wider Horsham

Extend bicycle network to secondary streets

Provide sheltered bicycle lockers and hoops at Horsham Station and all community facilities and key destinations

Improve cycling and pedestrian connections to the Horsham town centre and key destinations

This is proposed to be a short term action.

Action 10.1-B

Pedestrian infrastructure

Extend and enhance pedestrian infrastructure (footpaths, street plantings, etc) Provide rest facilities (seats, water bubblers) at key locations

Improve pedestrian-scale lighting, especially along key routes

Install a system of pedestrian way-finding signage

Improve pedestrian amenity through paving, landscaping, lighting and other initiatvies

This is proposed to be a short term action.

Action 9.1-C Bus services

Horsham, to ensure adequate coverage trips, including:

- Increased frequency (30 minutes of less)
- Evening services

- Saturday / weekend services (all day) Provide attractive, accessible and well-lit bus-shelters, including along the

proposed "green ways"

Purpose/intent:

potential benefits: Benefits:

- Potential opportunities:

Action 10.2-A

Electricity Co-generation / Tri-generation Explore opportunities for electricity co-generation /tri-generation with industries in Horsham North.

This is proposed to be a medium term action.

Review bus routes throughout Horsham North, and connecting to central Review and extend bus timetables to support commuter and recreational

Strategy 10.2: Renewable Energy and Resources

Investment in and development of infrastructure for renewable energy and resources will bring particular opportunities for Horsham North, and various

 Reducing carbon emissions through local, renewable energy generation Reducing energy costs for local residents

Electricity co/tri-generation at former CMI Foundry Site and other

industrial uses located throughout Horsham North, to supply heat and

cooling for industrial use, and energy for domestic and industrial use

- Solar electricity generation, in a centralised location

Solar hot-water installation program for individual dwellings

Action 10.2-B

Solar electricity / Solar hot-water

Investigate feasibility of large-scale or centralised solar electricity production, perhaps integrated with the proposed Community Hub development. Promote and subsidise the adoption of solar hot-water systems to local residences

This is proposed to be a medium term action.

Action 10.2-C

Wind power

Investigate the feasibility of a large-scale wind power facility on the outskirts of Horsham North, and/or small-scale wind generation within the urban area.

This is proposed to be a medium term action.

Action 10.2-D

Third-pipe recycled water distribution

Investigate the feasibility of third-pipe recycled water distribution throughout Horsham North

Incorporation of third-pipe system with public water infrastructure (for parks and gardens) and proposed food production areas may reduce implementation costs

Consult with Grampians-Wimmera-Mallee Water (GWMWater)

This is proposed to be a medium term action.

Strategy 10.3: Food production and carbon emission offsets Purpose/intent:

Horsham North benefits from an abundance of arable/productive land in close proximity to the urban area, forming a 'green-belt'. This are could be utilised for expansive 'urban farming', producing healthy, affordable food for local consumption, and a source of work and training for local residents.

Other related opportunities include collecting household food waste for reprocessing/fertilising, third-pipe recycled water distribution from Grampians-Wimmera-Mallee Water, and carbon sequestration through tree planting.

Action 10.3-A

Establish localised food production

Investigate opportunities to utilise agricultural land adjoining the urban area of Horsham North for local food production.

Establish community based programs for involving residents in food production, harvesting, exchanging and selling, including education and training opportunities for children and adults.

This is proposed to be a short term action.

Action 10.3-B

Establish food and garden waste reprocessing facility

Establish the collection of household (organic) and garden waste for commercial composting reprocessing Collect farm waste for fertilising food production areas

This is proposed to be a medium term action.

Action 10.3-C

Tree planting and carbon sequestration

Engage local community groups in tree planting programs Collect carbon credits for community (or private) programs, and measure the impact of local efforts Establish replanting programs for the periphery (hinterland inc. police paddocks) and public domain (including recreation reserves and nature strips)

This is proposed to be a short term action.

Strategy 10.4: Providing 'Green-Collar' Employment Purpose/intent:

New business activity and economic development is much needed in Horsham North, and will bring associated benefits including employment opportunities, training and education, and opportunities to 'clean-up' unsightly parts of the urban area, improving appearances, amenity and safety.

Action 10.4-A

Attract innovative 'green-industries' to Horsham North

Improve / remake the image of Horsham North through green-industry initiatives - encouraging sustainability-focussed business to locate in Horsham North, through incentives and synergistic planning. Engage local young people by providing opportunities for 'green-collar' employment and training support (through TAFE, High School, etc) Identify local and regional parties (private and public) that may be interested in establishing green-industries in Horsham North Devise a strategy to encourage green-industries to invest in business development, local employment and training, as part of a business 'incubator' facility or regional program for sustainable economic development. Consult with local education providers for training opportunities and synergies with prospective green-collar employers.

This is proposed to be a medium term action.

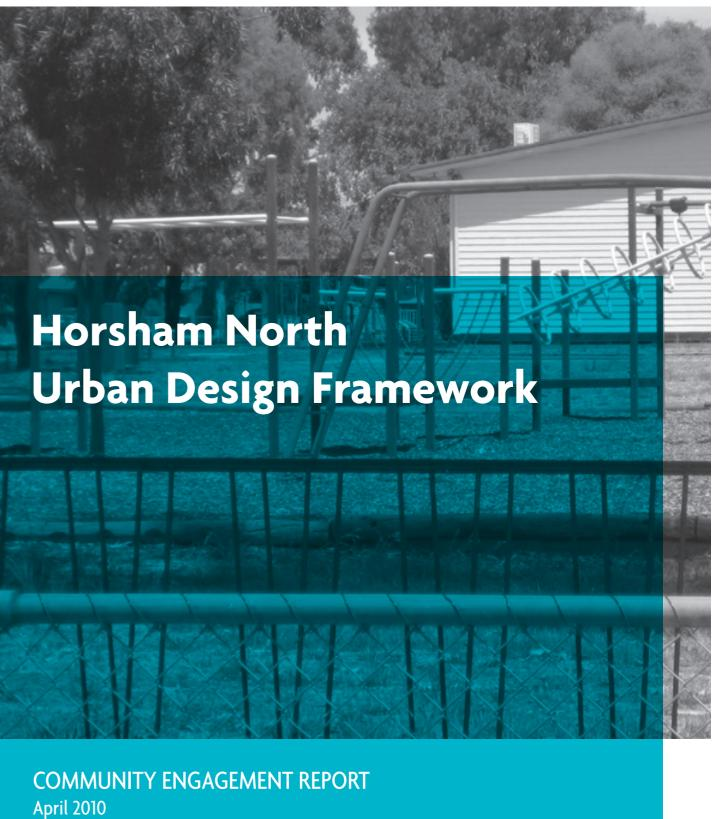
Framework North Urban Design Framework Urban Design Horsham 1 ... Part






Place Partners Community Engagement Report

Part C t Report





Place Partners 76 Adelaide Street Woollahra NSW 2025 Australia Tel +61 (2) 9386 1463 www.placepartners.com.au ABN 97 134 359 372 © 2010 All information remains the intellectual copyright of Place Partners.





Horsham North Urban Design Framework

Community Engagement Report

4 May 2010

Contents

Part A	
1. Introduction	1
2. Methodology	2
3. Executive Summary	3
 Urban Design Framework 	3
- Children's Hub	5
Part B Summary of Findings	
1.0 Horsham UDF	6
1. Residents Workshop	6
2. Business Workshop	10
3. Mothers Workshop	12
4. Salvation Army Survey	17
2.0 Children's Hub	19
1. Stakeholder Workshop	19
2. Residents Workshop	23
3. Business Workshop	24
4. Mothers Workshop	25
5. Supported Playgroup Survey	26
Part C Appendix	28
1. Workshop Agendas	

- 2. Salvation Army Survey
- 3. Children's Hub Supported Playgroup Survey

List of tables

Table 1: Horsham North UDF Community Engagement Strategy Table 2: Community Engagement - Key Find Table 3: Community Engagement – Physical Table 4: Community Engagement - Social Fi Table 5: Community Engagement - Physical Table 6: Community Engagement – Social O Table 7: Residents Workshop: Issues and op Table 8: Residents Workshop: Horsham North Table 9: Business Workshop: Issues and opp Table 10: Challenges and opportunities of do Table 11: Mothers Workshop: Horsham North Table 12: Mothers Workshop: Things to do in Table 13: Salvo's Survey: Best and worst thin Table 14: Salvo's Survey: Things to do in Hor Table 15: Salvo's Survey: Favourite and least Table 16: Stakeholder Workshop: Advantage Children's Hub in Horsham North Table 17: Stakeholder Workshop: Facilities th and need more than a Children's Hub Table 18: Resident's Workshop: Advantages Children's Hub in Horsham North Table 19: Resident's Workshop: Facilities the and need more than a Children's Hub Table 20: Resident's Workshop: Descriptive

Table 21: Mother's Workshop: How the Child

List of Maps

Map 1: Residents Workshop – Horsham North
Map 2: Mothers Workshop – Horsham North
Map 3: Stakeholders Workshop – Suggested



www.placepartners.com.au

2
3
3
4
4
4
6
9
10
11
14
16
17
17
18
19
21
23
23
24
24

th general place findings	8
general place findings	15
I Children's Hub locations	22

Introduction

Place Partners is a place making consultancy providing community engagement services for the Urban Design Framework for Horsham North being prepared by SJB Urban.

The purpose of the Horsham North Urban Design Framework (UDF) is as a planning and design study of the area known as Horsham North; to provide a set of recommendations, guidelines and strategies to deliver change and growth for Horsham North's future. While the framework should look at long-term neighbourhood development and the regeneration of the Horsham North area, it importantly must also reflect the needs and aspirations of the community.

Horsham North is an area known to have a very high socio-economic disadvantage with a number of social issues, including: significant unemployment, alcohol and drug abuse, family violence and truancy. While a number of renewal activities have already been activated, these focus particularly on social welfare and community opportunities.

Place Partners role was to coordinate and facilitate the community engagement component of the project; and to feed the community desires regarding the future of their place into the UDF. This report comprises the findings from all of the resultant findings conducted as part of the process of engaging with the Horsham North community.

An additional engagement task was added to the initial process. Its goal was to conduct a preliminary investigation to gauge the community's level of interest and ideas for a Children's Hub located in Horsham North. The Children's Hub concept was originally proposed to provide an educational and experiential facility that shared community services and resources and offer a new approach to childhood learning. An integrated service delivery approach was considered the best way forward to; improve local access to community services, community building, as well as address some of the social issues and inequalities in the area. A Project Plan was developed in 2008; however, no specific community engagement had been done for this proposal. This engagement task was used to reignite the discussion in light of future planning and the UDF. The findings from the Children's Hub engagement have also been included in this report.

Methodology

A broad range of consultation methods was used to reach as many members of the community as possible for community input regarding the UDF and Children's Hub. This included holding a number of workshops and focus groups, as well as one-on-one surveys with the community. While some research methods were specifically focussed on the Children's Hub, such as the Supported Playgroup survey, all other workshops and focus groups combined both topics to gauge the community response. For the purpose of this report the findings have been separated.

The following community groups were targeted through the following methods:

Table 1: Horsham North UDF Community Engagement Strategy

	Attendees	UDF	Children's Hub
Stakeholder Workshop	C 45	Х	Х
Residents Workshop	14	Х	X
Business owners and associations focus group	8	Х	X
Mothers focus group	7	Х	X
Salvation Army short one-on-one surveys	15	Х	
Supported Playgroup one-on-one surveys	8		X

The workshops and focus groups were held over a two day period on Monday 29th and Tuesday 30th March, at the Salvation Army's Children's Church in Horsham North. The Mothers focus group was held externally at a local hairdressing salon, and the surveys were conducted at the Salvation Army Tuesday lunch, the Horsham North Primary School, and the Horsham North Supported Playgroup.

While the Stakeholder Workshop was extremely well supported with approximately 45 attendees, the Residents, Business and Mothers groups attracted much smaller attendance. The workshop times had been considered carefully to attract as many people as possible, and a widespread invitation process had been activated, there was little enthusiasm generated for these workshops. The invitation for the Residents Workshop was published in the resident newsletter with a database of 700 local residents, however, it was indicated that very few people actually received invitations or knew about the workshops. Poor attendance may relate to low local interest levels in community matters, possibly associated with the transient community generally connected to the public housing in the area. Local business operators also appeared to have difficulty taking the time out of work commitments to attend the breakfast workshop.

The people who did attend the workshops were extremely supportive of the process and were able to provide valuable insight into the community of Horsham North, the issues facing it currently and their desires for its improvement. There were a number of residents who appeared to come specifically out of concern for a new electrical business locating itself into what they see as a residential area. They were, however, able to voice their concerns for this issue and follow up directly to Mayor Michael Ryan and other Council staff, who were in attendance in all of the workshops excepting the Mothers Group.

www.placepartners.com.au

76 Adelaide Street Woollahra NSW 2025 Australia Tel +61 (2) 9386 1463 ABN 97 134 359 372

1

www.placepartners.com.au

76 Adelaide Street Woollahra NSW 2025 Australia Tel +61 (2) 0386 1463 ABN 07 134 350 372

Executive Summary

The process of engaging with the Horsham North community has revealed a community disappointed and frustrated in the position it finds itself in. There is a strong community spirit, defined by its long-term local residents, who feel forgotten and neglected by the rest of the Horsham community. The community feel the negative identity associated with Horsham North, has been unfairly attached to them and combined with the physical isolation from the town south of the railway line, makes them feel socially isolated from the greater community.

The Horsham North community; strongly supportive of each other, with many diverse and wonderful characters, also revealed the shadow of its many social issues. It is a community that finds itself in a position where they need assistance to reverse the cycles that are being perpetuated here, be they poverty, crime, family violence, drugs, alcohol or lack of education.

The key findings that emerged from the research indicate the following:

Table 2: Community Engagement – Key Findings

- 1. The community has a desire to renew its sense of pride There is a solid, supportive community base that wants a friendly, bright future for a Horsham North that is loved and cared for by all.
- 2. Making connections within the community is important to rebuilding its future

Allowing physical connections to be made within and through the public realm is desired for building social connections; to reconnect people with each other and with the surrounding natural environment and greater city area.

- 3. Education is strongly supported as the key to creating a better future The Children's Hub concept has been embraced by many in the community as a positive way forward to provide the support network needed for local children at the early intervention stage to give them better opportunities in life. Education for all ages also includes: adult education, new mothers and general health and well being.
- 4. Future provision of services should be accessible to all The community appears very inclusive and supportive of each other's needs and the desire for a range of affordable options for: housing, public spaces, services and retail options.

The research also uncovered specific concerns for each of the following:

Table 3: Community Engagement – Physical Findings

Physical findings

- Lack of maintenance of streets and footpaths
- Lack of street lighting
- Lack of public transport seating and weather cover
- Lack of shops

- Industrial entry points to Horsham North detract from aesthetics and add to negative perception about the people and place of Horsham North

- Limited open public and community gathering spaces
- Rail line represents a physical and mental barrier to entering Horsham North

Table 4: Community Engagement - Social Findings

Social findings

- Stigma of the name Horsham North affects community morale, business development and land prices
- Community divide between long term locals and community housing/transitional residents
- Lack of safety on the streets and police patrol of the area
- Drug and alcohol issues create a negative perception of the identity and safety of the area - Lack of control and guidance of children through school system negatively affects the identity and
- safety of the area
- Racial and inter-generational tension, affecting community cohesion
- Lack of activity generated in Horsham North

Opportunities

The community also shared what it considered to be the opportunities for the physical and social aspects of Horsham North:

Table 5: Community Engagement – Physical Opportunities

Physical

- Rename Horsham North

- Investment in the place and its people, in the public realm and ongoing maintenance will have multiple benefits including: building pride of the community in their place, begin to reverse the negative perceptions of the place, and create visible physical places that are better for its residents (building physical connections will build better social connections) This investment could include:

- Community gathering spaces: needed to provide opportunity for outdoor gathering and assist building community
- Better transport and connecting paths through the area and with Horsham will work to get more people out and active on the streets, providing natural surveillance of the place and reduce isolation of Horsham North
- Improved footpaths, street lighting and furniture ٠
- Gateway entry points: welcoming entry points to Horsham North that signal how proud the ٠ residents are of their place

Table 6: Community Engagement - Social Opportunities

Social

- Children's Hub represents an investment in the future of Horsham North as well as targeting early
- childhood development to give socially disadvantaged children a better start in life - Investment in child and maternal health as well as parent support and education is seen as vital to providing a better start in life for disadvantaged children. Giving parents an education in parenting will provide better knowledge within the broader community about education, health, behaviour and social responsibility. In turn they will be able to pass on this knowledge to their children, the intention being to break the disadvantaged cycle seen between generations oh Horsham North families
- Community based projects and activity will provide much needed community support, surveillance and building opportunities

Children's Hub

The research has shown divided opinion about the need for a Children's Hub vs. the need for a 'Community Hub', providing for the entire community. It has been indicated by some community members that many services are already available and accessible in Horsham. However, it appears that the social disadvantage experienced by many of the community prevents their access to the services.

A balance needs to be found between the potential to build on and improve the existing resources, providing additional services and better funding, OR provide the community with a fresh start and a visible investment in them and Horsham North. The community is generally excited by this proposal, and desire change and a better future. They see the Hub as providing the catalyst for change and future development, in addition to the benefits of the co-location of services and facilities and the opportunity to build community cohesion.

The location of any type of facility is an issue that will require detailed consideration. There is great concern that if a facility were located specifically at Dudley Cornell Park, the community would be losing a valuable asset that is one of the very few open, and green, spaces within Horsham North.

Part B Summary of Findings

1.0 Horsham Urban Design Framework

The following pages provide an outline of the discussions and feedback gained from the Horsham community regarding any current issues, future opportunities and priorities for future development in Horsham North.

This report aims to capture and organise the information collected from the two days of engagement in Horsham North. Original workshops notes, surveys and worksheets are also available upon request.

1.1 Residents Workshop

The Resident's Workshop saw 9 local community members, and 5 Council staff, attend a two hour evening session. These were predominantly older members of the community, but two young children (8-12yrs) were also in attendance with their mother and were able to provide a youth perspective for the evening, particularly relevant for the places they liked around Horsham North.

The workshop was broken into two parts, the first part focussing on Horsham North now; it's issues, any ideas and opportunities, its current and future character. The second part focussed on the Children's Hub and gauging the community's response to the idea.

The following questions were put to the entire group. Tables of 2-4 people were asked to work as a group to brainstorm their responses. Part One questions included:

- 1. What are the issues and opportunities facing Horsham North now?
- 2. Using the Worksheet tell us about Horsham North? Where are the good places, bad places, what should change, what should not change etc
- 4. If Horsham North was a famous person how would you describe him/her?

The responses to the questions are as follows:

Q1. What are the issues and opportunities facing Horsham North now? (These have been listed in no particular order)

-----.

Current IssuesFuture OpportunitiesLack of housingA park at the end of Watt/Hennessy and Winifred Sts with BBQ facilitiesThe state of the Office of Housing property (disrepair) vs. private housesFamily and children's activity centreSafety in the street (lack of) and slow police response timesRedevelopment of the school and kinderLack of street lightingAffordable land for private housingLack of resident supportLocal residents should speak positively about the areaFootpaths in disrepairOrganise community clean-up daysHorsham North is stigmatizedPut in bells and boom gates at McPherson and Wawunna Rd and fill in underpassesMinistry of Housing has shifted the slums out of Melbourne to HorshamCouncil cleanup days for hard rubbish pickupsHorsham North is seen as 'different' (why?)More play areas and parks (advertise events)A large-scale electrical business is beingImprove standard of schooling and play areas	Table 7: Residents Workshop: Issues and opportunities facing Horsham North now		
Winifred Sts with BBQ facilitiesThe state of the Office of Housing property (disrepair) vs. private housesFamily and children's activity centreSafety in the street (lack of) and slow police response timesRedevelopment of the school and kinderLack of street lightingAffordable land for private housingLack of resident supportLocal residents should speak positively about the areaFootpaths in disrepairOrganise community clean-up daysHorsham North is stigmatizedPut in bells and boom gates at McPherson and Wawunna Rd and fill in underpassesMinistry of Housing has shifted the slums out of Melbourne to HorshamCouncil cleanup days for hard rubbish pickupsHorsham North is seen as 'different' (why?)More play areas and parks (advertise events)	Current Issues	Future Opportunities	
The state of the Office of Housing property (disrepair) vs. private housesFamily and children's activity centreSafety in the street (lack of) and slow police response timesRedevelopment of the school and kinderLack of street lightingAffordable land for private housingLack of resident supportLocal residents should speak positively about the areaFootpaths in disrepairOrganise community clean-up daysHorsham North is stigmatizedPut in bells and boom gates at McPherson and Wawunna Rd and fill in underpassesMinistry of Housing has shifted the slums out of Melbourne to HorshamCouncil cleanup days for hard rubbish pickupsHorsham North is seen as 'different' (why?)More play areas and parks (advertise events)	Lack of housing	A park at the end of Watt/Hennessy and	
(disrepair) vs. private housesRedevelopment of the school and kinderSafety in the street (lack of) and slow police response timesRedevelopment of the school and kinderLack of street lightingAffordable land for private housingLack of resident supportLocal residents should speak positively about the areaFootpaths in disrepairOrganise community clean-up daysHorsham North is stigmatizedPut in bells and boom gates at McPherson and Wawunna Rd and fill in underpassesMinistry of Housing has shifted the slums out of Melbourne to HorshamCouncil cleanup days for hard rubbish pickupsHorsham North is seen as 'different' (why?)More play areas and parks (advertise events)		Winifred Sts with BBQ facilities	
response timesAffordable land for private housingLack of street lightingAffordable land for private housingLack of resident supportLocal residents should speak positively about the areaFootpaths in disrepairOrganise community clean-up daysHorsham North is stigmatizedPut in bells and boom gates at McPherson and Wawunna Rd and fill in underpassesMinistry of Housing has shifted the slums out of Melbourne to HorshamCouncil cleanup days for hard rubbish pickupsHorsham North is seen as 'different' (why?)More play areas and parks (advertise events)		Family and children's activity centre	
Lack of resident supportLocal residents should speak positively about the areaFootpaths in disrepairOrganise community clean-up daysHorsham North is stigmatizedPut in bells and boom gates at McPherson and Wawunna Rd and fill in underpassesMinistry of Housing has shifted the slums out of Melbourne to HorshamCouncil cleanup days for hard rubbish pickupsHorsham North is seen as 'different' (why?)More play areas and parks (advertise events)		Redevelopment of the school and kinder	
the areaFootpaths in disrepairOrganise community clean-up daysHorsham North is stigmatizedPut in bells and boom gates at McPherson and Wawunna Rd and fill in underpassesMinistry of Housing has shifted the slums out of Melbourne to HorshamCouncil cleanup days for hard rubbish pickupsHorsham North is seen as 'different' (why?)More play areas and parks (advertise events)	Lack of street lighting	Affordable land for private housing	
Horsham North is stigmatizedPut in bells and boom gates at McPherson and Wawunna Rd and fill in underpassesMinistry of Housing has shifted the slums out of Melbourne to HorshamCouncil cleanup days for hard rubbish pickupsHorsham North is seen as 'different' (why?)More play areas and parks (advertise events)	Lack of resident support		
Wawunna Rd and fill in underpassesMinistry of Housing has shifted the slums out of Melbourne to HorshamCouncil cleanup days for hard rubbish pickupsHorsham North is seen as 'different' (why?)More play areas and parks (advertise events)	Footpaths in disrepair	Organise community clean-up days	
Melbourne to HorshamHorsham North is seen as 'different' (why?)More play areas and parks (advertise events)	Horsham North is stigmatized	5	
		Council cleanup days for hard rubbish pickups	
A large-scale electrical business is being Improve standard of schooling and play areas	Horsham North is seen as 'different' (why?)	More play areas and parks (advertise events)	
	A large-scale electrical business is being	Improve standard of schooling and play areas	

www.placepartners.com.au

76 Adelaide Street Woollahra NSW 2025 Australia Tel +61 (2) 9386 1463 ABN 97 134 359 372

3. If Horsham North was a person - how would you describe him/her? Now? In the future?

relocated to Anderson St. This will cause:	
increased traffic	
increased noise	
disruption to the neighbours	
increased opportunities for theft/vandalism	
Better maintenance of Office of Housing property would encourage residents to look after their own houses. Office of Housing should sell off their land when derelict buildings demolished to encourage private property	Better footpaths, gutters and roads
Issuing of business/commercial permits within residential area (Re Electrical business)	Return kindergarten and community health centre
Wrong side of tracks	Utilise the buildings that are available already i.e. North Horsham primary
Storm water drains can't cope with rain	Land to develop
Footpaths	Use the people and camaraderie of neighbours
Schools need to be looked at – have different campuses	Allow built fences around private homes – allow us to have some pride in our homes
Bus stops don't have seating or lighting	
Stigma of Horsham North affect property prices (lower rents and prices)	
Lack of shops and infrastructure	
Lack of employment	

Q2. Using the Worksheet tell us about Horsham North? Where are the good places, bad places, what should change, what should not change etc.

The participants were provided with an aerial map of the site and asked to provide their thoughts about Horsham North now. The aerial photo on the following page shows what was noted in this exercise.

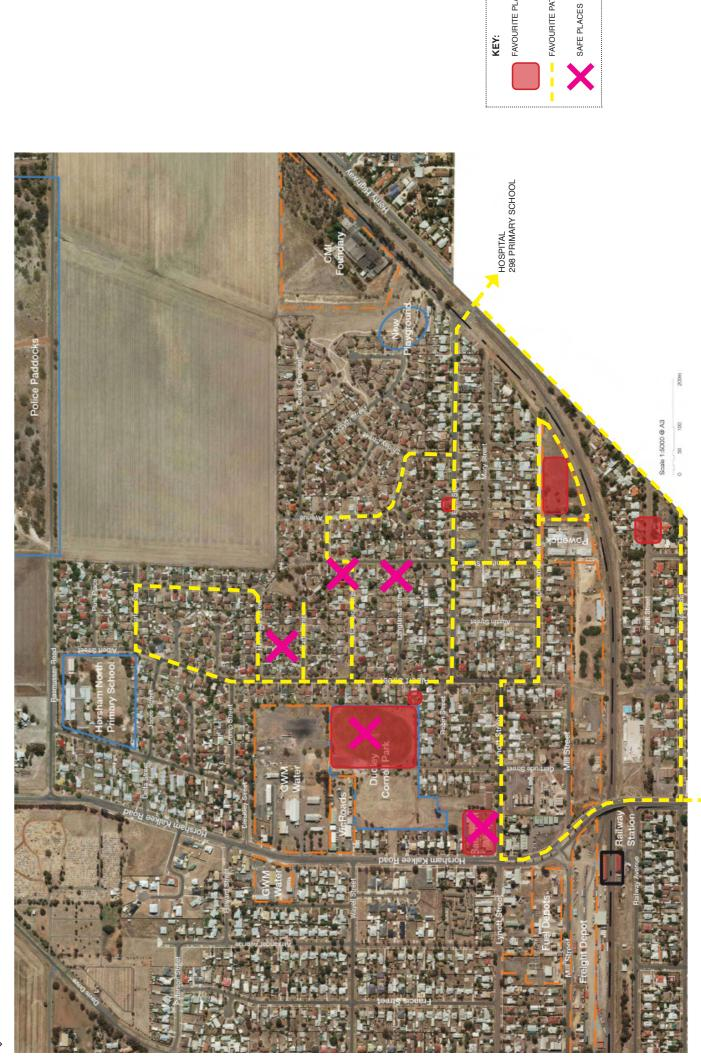
Additional points to note from this exercise are as follows:

- People's residences were often noted as favourite and safe places
- While noting favourite paths, it was noted that people would not walk outside at night at all
- No-go areas included Forsyth St for the drugs
- Desired amenities included: pool, doctors, dentists and shops
- The children liked Dudley Cornell Park "because we have the oval to play on"
- The children also noted, "I don't like to go outside because I don't feel safe"
- Railway lands were noted as "tidy, peaceful and quiet" and it was hoped they stay that way
- It was desired the gymnasium at Horsham North was kept as a community asset

www.placepartners.com.au

76 Adelaide Street Woollahra NSW 2025 Australia Tel +61 (2) 0386 1463 ABN 07 134 350 372 > TELL US ABOUT... HORSHAM NORTH

7



MAIN STREET SHOPS 298 PRIMARY SCHOO

Q3. If Horsham North was a person - how would you describe him/her? Now? In the future?

Table 8: Residents Workshop: Horsham North as a person - now and in the future

Now	Future
Underutilised (people and place)	No stigma
Great	Cleaner
Happy to live here	Accessible
Disappointment	Safe
Making an effort now	Maintained
Scruffy	Better transport
Character	More services
No-go zone	Quiet
Afraid of Horsham North (other people)	Family friendly
Lack of understanding	More for kids of all ages
Exposed	Want people to stay here
Accepting	Supportive friendly community
Diverse (people)	Community taking charge
Real community	Things get finished
No-go zone	Accessible to all
Afraid of Horsham North (other people)	Need assistance
Lack of understanding	Opportunities
Exposed	
Accepting	
Diverse (people)	
Real community	

Q4. If Horsham North was a famous person – how would you describe him/her?

When asked if Horsham North was a famous person - how would you describe him/her now, the workshop participants responded initially with Kyle Sandilands. It was felt he was controversial and doesn't care about what other people think of him. However, it became clear through group discussion that the Horsham North character might actually be at the butt of Kyle Sandilands jokes rather that Kyle himself, thus suggesting that there might be no famous person equivalent, or name that sprang easily to mind.

When asked to consider who Horsham North might be in the future, Rebecca Gibney was suggested. The reasons for this choice were that she is familiar and beautiful and people don't say bad things about her. It was indicated that the Horsham North of the future be a place that people would like to come too. Interestingly the two famous people suggested are both on free-to-air, prime time, popular, Australian TV shows, which is perhaps suggestive of a) the popular, recreational habits of the local community, as well as b) a narrower scope of thinking that comes with lack of access to education and the broader world.

1.2 Business Workshop

The Business Workshop was a breakfast workshop targeting the small number of local Horsham North businesses as well as various local business associations. The early time slot aimed at gaining access to the business community before the working day began. Unfortunately there was very small attendance outside of Council, with only three local business representatives alongside five Council representatives.

A round table discussion allowed participants to share their ideas and local business knowledge and the questions asked were as follows:

- 1. What are the issues and opportunities generally facing Horsham North now?
- 2. What are the challenges of doing business in Horsham North and why?
- 3. What are the opportunities for business in Horsham North and why?
 - 4. How could the UDF help business development in Horsham North?
 - 5. How will a Children's Hub help the economic situation in Horsham North? What are the business co-location opportunities?

Q1. What are the issues and opportunities generally facing Horsham North now?

Participants were asked for their top 3 general issues and opportunities currently facing Horsham North. The responses have been noted below:

Table 9: Business Workshop: Issues and opportunities facing Horsham North now		
Issues	Opportunities	
Replacement of the second oval at Dudley Cornell Park	Friendliness, down to earth people	
Overcoming stigma of Horsham North – existing idea that this side is not doing so well	Develop reason to visit (CMI park?)	
Lack of viable ongoing business opportunity	Rebrand	
Lower education standard	Gardens	
Sporting facilities	Leverage flow-ons from industrial uses, e.g. CMI	
Natural barrier of the rail network	Facilitate home based business growth; move into shopfronts	
Lack of a central focus/drawcard (as a basis for investment and critical mass)	Open up the area	
Dominance of Industrial uses for commercial activity	Improve housing	
Low socio-economic class, poverty, segregation, violence/alcoholism	Build social connections	
Branding (take the North out of Horsham North)	Bike paths (better transport generally)	
Infrastructure/footpaths	Develop Dudley Cornell Park to encourage more use	
Access	Relocation of rail network	
Horsham North seems to be standing on its own with little help to link it to Horsham Central	More use of Dudley Cornell Park including Clubrooms	
No inviting reason to come to Horsham North	Improve connectivity – road and footpaths	
	Improvement in quality of housing stock	
	Embrace and celebrate local Indigenous culture within Horsham North for all Horsham and Wimmera	
	Improve the aesthetics of the place	

www.placepartners.com.au

Q2&3. What are the challenges and opportunities of doing business in Horsham North and why?

It was suggested by Chris McNeill of SPADE Consultants, that Horsham North has enough critical mass to support a small-scale convenience store, such as an IGA. The conversation was then opened up to discuss the challenges and opportunities for business in Horsham North.

Negative perceptions and the stigma of Horsham North was a key topic of conversation. Getting people into the area to do business and making it a habit was considered a major challenge given the current poor perceptions of the area. It was also particularly noted that the first impressions upon entry to Horsham North; at the overpass and its adjacent rail lines as well as the cemetery at the western Hazel St entry, were not welcoming and prevented people from entering the Horsham North area.

Additional challenges and opportunities have been noted below:

Table 10: Challenges and opportunities of doing business in Horsham North

Challenges	Opportunities
Entrances at North and South are very unattractive, industrial areas (the overpass and cemetery), particularly the fencing	Horsham North needs to have something unique that is not offered anywhere else – to try and break down the barriers
Perceptions – how people look at Horsham North is the problem	Community centre focussing on children's health
Lack of co-habiting businesses	Establish a commercial/business precinct on the GWM site
Getting people to come over to Horsham North and then to surprise them once they are here	Build a children's hub/education precinct
Finding the right locations for business – the streets are short and messy and people find getting around very hard	Redevelopment of VicTrack land and gateway precinct
There is not enough demand for business to relocate	Advertise business in the area
Established businesses don't draw new business across the rail line	Pockets of convenience needed in the residential area
	Getting people into the habit of doing business in Horsham North
	Enhance the north east corner
	Focus activity rather than spreading it
	A gateway statement to Horsham North, a 'wow' factor entry point

Q4. How could the UDF help business development in Horsham North?

The UDF was considered as an opportunity to develop the Horsham North area for the benefit of the whole of community, which would hopefully begin to break down the negative perceptions of the area, which would in turn provide an opportunity for future development to thrive. It was not expected by the workshop attendees that business development would be an immediate benefit of the UDF. More importantly, reconnecting Horsham North with Horsham was considered very important, as well as enhancing connection within the area, between the community, different places and the environment. From a business perspective, the branding and advertising of business in Horsham, may be driven by creating better entry points to the area which can be directly helped by the UDF.

Some additional suggestions were noted as follows:

- The Children's Hub at Dudley Cornell Park could provide children's services, as well as a café, newsagency, library in an attractive setting of tables in gardens
- Location of parks, bike paths, future business locations
- Relocate the rail precinct
- Create connectivity to regain balance with the city .
- Greater use and development of existing green spaces Police Paddock to Wimmera River

www.placepartners.com.au

76 Adelaide Street Woollahra NSW 2025 Australia Tel +61 (2) 9386 1463 ABN 97 134 359 372

1.3 Mothers Workshop

The local hairdressing salon at 15 Edith St was used as the venue to gather a small number of local mothers in a location that might encourage easy conversation. Six women (including two Council and HCAC Representatives) gathered, as well as one of the attendee's young daughters. One woman had also previously attended the business workshop. She described her intimidation at having to talk at the Business Workshop as she felt she had little to offer in comparison to the other (predominantly male) attendees. Having experienced the earlier workshop, she was really valuable in the Mothers Workshop, encouraging the other women to think of ideas and developing her own further. She found the Mothers Workshop a much more relaxed and enjoyable experience.

This workshop was also conducted in two parts, the first part focussing on Horsham North now; its issues, any ideas and opportunities, its current and future character, and the second part focussing on the Children's Hub and gauging the women's response to the idea. The findings for the second part can be found in section 2.4 of this report.

The following questions were asked of the attendees.

- 1. Choose one or more images that describe to you the best future for Horsham North
- 2. If Horsham North was a person how would you describe him/her? Now? In the future?
- 3. What are the issues and opportunities facing Horsham North now?
- 4. Using the Worksheet, tell us about Horsham Nth now. Where are the good places, bad places, what should change, what should not, which ways you travel through etc
- 5. What can you do in Horsham North now? What would you like to be able to do in the future?

Q1. Choose one or more images that describe to you the best future for Horsham North

A number of image cards were used as a starting point for the workshop and to quickly get the participants into thinking about their place, how they use it and why. The images shown on the following page were chosen to describe the desired future for Horsham North. Most women chose two or more images to express their thoughts.

The images indicated Horsham North in the future where the following can happen:

- · People gather and do things together
- Can meet new people
- Active outdoor exercise
- Day and night activities (e.g. night markets)
- Friendly meeting places
- Nice architecture, good buildings/art and colour (public and private buildings)
- Community art installations
- Positive look and feel
- Bright entrances to building and area •
- Relaxing places for kids and adults •
- Covered and outdoor play spaces (adjacent to café's)
- Different places for different ages

76 Adelaide Street Woollahra NSW 2025 Australia Tel +61 (2) 9386 1463 ABN 97 134 359 372

www.placepartners.com.au



HORSHAM NORTH OF THE FUTURE

People gather and do things together Can meet new people Active outdoor exercise Day and night activities (e.g. night markets) Friendly meeting places Nice architecture, good buildings/art and colour Bright entrances to building and area **Community art installations** Positive look and feel **Relaxing places for kids and adults** Covered and outdoor play spaces (adjacent to café's) Different places for different ages



Q2. If Horsham North was a person - how would you describe him/her? Now? In the future?

Table 11: Mothers Workshop: Horsham North as a person now and in the future

Now	Future
Scared of change	Open – streets as well as attitudes
Friendly	Inviting to all
Lonely (no gathering spots)	Happy kids – happy parents
Tension between groups	Revamped
Wary	Services
Who is the voice for this area?	Gathering Spaces
No respect	
Isolated	
Angry (at the physical environment)	
Unhappy	
Frustrated	
Has potential	

Q3. What are the issues and opportunities facing Horsham North now?

- No lighting
- No seating
- Hoon driving
- Lack of police presence
- Poor traffic management
- Racial tension
- Inter-generational family tension
- Lack of rubbish removal (hard rubbish)

Q4. Using the Worksheet, tell us about Horsham Nth now. Where are the good places, bad places, what should change, what should not, which ways you travel through etc

The group worked together and using an aerial map of the site provided their thoughts about Horsham North now. The following aerial photo shows graphically what was noted.

Additionally the following comments were noted as this exercise was completed:

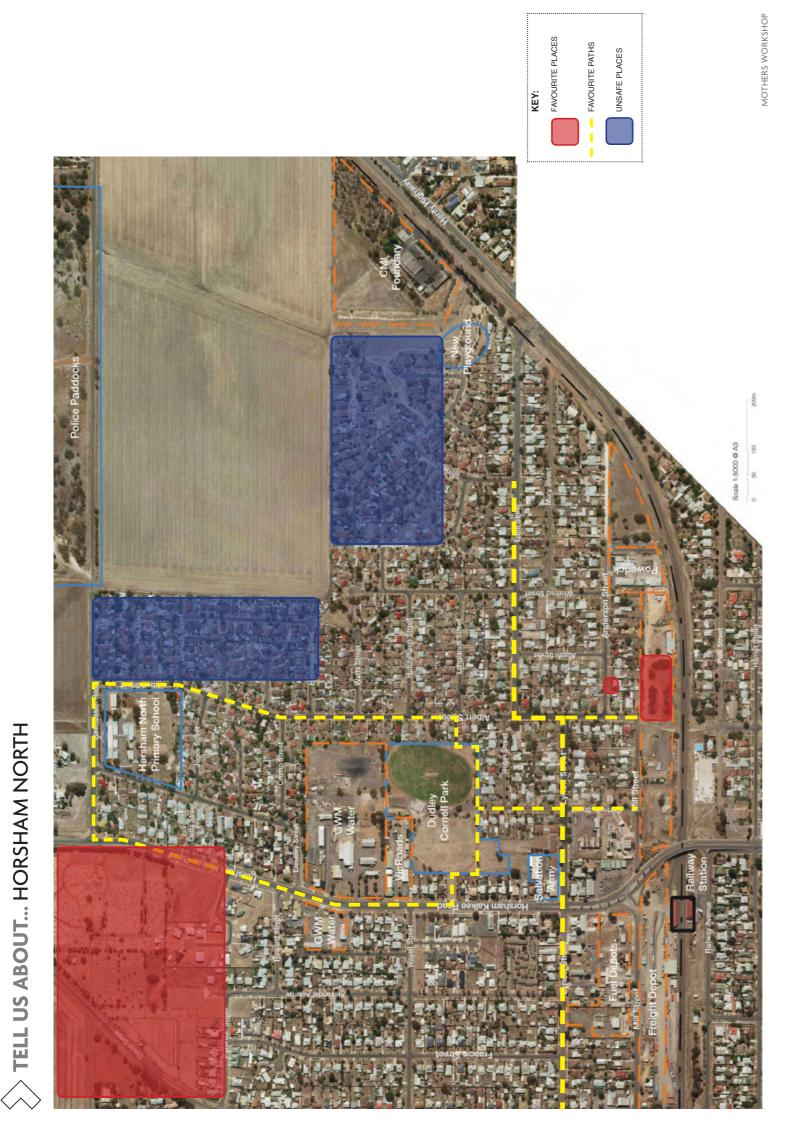
- The women generally felt safe only in their immediate neighbourhood areas for outdoor exercise. "I walk these streets because I know them"
- Additional favourite walks also included Rasmussen Rd and Riley's Road, as well as the cemetery area
- The rail underpasses would only ever be used during the day time and very rarely

www.placepartners.com.au

76 Adelaide Street Woollahra NSW 2025 Australia Tel +61 (2) 9386 1463 ABN 97 134 359 372



The areas noted as un-safe were described as 'no-go areas'. The women did not feel very welcome, thought these places were ugly and unkept with cars on the nature strips, long grass and rubbish. They also described these places as having bad vibes and a lot of tension in the air



Q5. What can you do in Horsham North now? What would you like to be able to do in the future?

Table 12: Mothers Workshop: Things to do in Horsham North, now and future

Now	Future
Hair done	Have a coffee
Salvation Army	Not have to worry about walking on the streets (better footpaths and streetscaping)
Play group	Fresh fruit and veg (cheap and good quality)
School	Post Office
Maternal child health	Service Station – small grocer, Subway, Milk, a deli
Community Vegetable Garden	Farmers Market
Milk and bread (expensive)	Better maintenance of public spaces
Public toilet (Police Paddock & Dudley Cornell park only)	Chemist, bakery – daily essentials
Little Athletics	Education
Soccer, cricket	
Fish and Chips (Edith St)	

www.placepartners.com.au

76 Adelaide Street Woollahra NSW 2025 Australia Tel +61 (2) 9386 1463 ABN 97 134 359 372

1.4 Salvation Army Survey

The Salvation Army Tuesday lunch provided another avenue to access the Horsham North community outside of the formal workshop engagement model. Each Tuesday the Salvation Army at its Kalkee St headquarters, provides lunch for community members who can come in and have a three-course meal for a very nominal price. It is also a great opportunity for families to meet up with each other, or a place to socialise with friends and neighbours.

During the one-hour lunch time period, four surveyors spoke with 15 individuals and groups and asked them the following questions:

- 1. What are the best things about Horsham North Right now?
- 2. What are the worst things about Horsham North Right now?
- 3. What sorts of things can you do in Horsham North right now
- 4. What would you like to be able to do in Horsham North in the future?
- 5. What are your favourite places in Horsham North and why?
- 6. What are the places you don't like going to and why?
- 7. Any other ideas about how to make Horsham North better for the community?

Q 1&2 Best and worst things about Horsham North right now...

Table 13: Salvo's Survey: Best and worst things about Horsham North right now

Best things?	Worst things?
The new fences on the commission housing	No bus shelters
It is very tidy	Hoon drivers
Parks are good	Lack of safety on streets at night
Daytime bus service is good	Nothing for children to do
People are friendly, great community, great neighbours	Town bus services is infrequent
Salvation Army – soup kitchen	Commission houses
Edith St hairdresser	Drugs/alcohol
Fairly quiet depending on what street you live in	The Bronx – the stigma of Horsham North
School is good	Bindi's – noxious weeds on footpaths
Community Action Centre	Transient population can make it difficult when you get bad neighbours
Lollipop lady at Kalkee Road	Burglaries/damage to property
It's a good place to live	There are no problems
Its handy to town	Footpaths
Kinder	Barking dogs
Peaceful and quiet	Ampol yard is an eyesore
	Lack of police patrol/no protection

Q 3&4 What can you do in Horsham North now? In the future?

Table 14: Salvo's Survey: Things to do in Horsham North now and future

Now?	In the future?
Foundry Park	Skate parks
There is nothing to do/not a lot/nothing really	Walk in streets without fear of attack
Home League (Salvation Army)	Big W, Kmart
Women's Group	Bakery
Church	Swimming pool
Carpet bowls on Thursday night at Hamilton Lamb Hall	Gym
School sports at Dudley Cornell Park	Bike paths
Good park at corner of Hennessy and White Street	Youth activities – education about work opportunities, career advice

www.placepartners.com.au

1	7	
1	1	

Salvation Army – music and church	Skating rink for the kids or BMX track	
Voluntary work	Redo Police Paddocks to make BBQ & picnic area	
Walk the dog	Bring back the drive-in cinema	
Christmas Carolling	A better playground – secure and fenced in, bigger, with more equipment and toilets	
Sports groups	Shops/cinema/entertainment – would use if closer	
Hairdresser	A good all round store for shopping	
Kinder/school	Restaurant	
	Grand stand at Dudley Cornell Park	
	Recreation centre – to bring in better people)	
	A safe environment	
	Community hall – that is affordable for hire	
	Public toilets	
	Another Nexus facility – youth focus with day trips and camps	
	More jobs - trucks, gardens, factories, labourers	

Q5&6 Favourite and least favourite places?

Table 15: Salvo's Survey: Favourite and least favourite places in Horsham North

Favourite?	L
Friends places (private homes)	S
Nexus	T
Dudley Cornell park for the sports activities	A
Salvation Army – friendly, welcoming and non threatening	C
The cemetery (visiting past relatives)	U
Home	T
Local cricket at the oval	C
Local college	

Q7 Any other ideas about how to make Horsham North better for the community?

- · Need more places for kids to go to, kids activities
- Upgrade the existing facilities work with what we have
- Need more business/industry to provide more employment •
- More facilities for the elderly
- More housing (affordable)
- Skate park
- Parks and green spaces
- Playground
- Organised school holiday activities
- More street lighting
- New indigenous school
- Leave Horsham North primary where it is current location is ideal
- Tidy the place up gardens and houses
 - Kids play area at the Salvo's
 - Bus shelter
 - Don't close Dudley Cornell parks ٠
 - Turn the bad reputation around
 - Bike paths, walking paths - linking Wimmera River to Police Paddock
 - Beautification of parks •
 - Public meeting places •
 - Have more social workers on our street to see how we live

www.placepartners.com.au

76 Adelaide Street Woollahra NSW 2025 Australia Tel +61 (2) 0386 1463 ABN 07 134 350 372

_east Favourite?

Shirley St – the Aboriginal kids beat you up

There is no reason to go there

Anywhere after dark

Creek Crescent feels unsafe

Underpasses

The railway station

Certain streets are no-go zones

2.0 Children's Hub

2.1 Stakeholder Workshop

The Stakeholder Workshop was held with a number of key stakeholders in Horsham, including, but not limited to representatives from: Dept. Human Services, Wimmera Health Care Group, Victoria Police, Dept. Education and Early Childhood Development and Horsham Rural City Council. This was the first workshop to be held as part of the community consultation process for the Horsham North UDF and a large number of people (approximately 45) were present at the meeting.

The first part of the meeting was facilitated by SJB Urban and looked at generating discussion around the four key Project Themes: Health, Education, Housing and Development, and Transport.

Place Partners facilitated the last half hour of the meeting, which focussed specifically on the proposed Children's Hub in Horsham North. The participants were asked the following questions:

- 1. What would be the advantages and disadvantages of providing Horsham North with a Children's Hub?
- 2. Is there another facility or other services the community would VALUE more? NEEDS more?
- 3. Where would this Children's Hub be best located? Where and why?

The concept of the Children's Hub had been raised frequently throughout the workshops. There was a great deal of concern that the Dudley Cornell Park has already been approved as the Children's Hub site, with limited understanding that the idea was still in proposal stage. The major issue raised with the proposed site was that the community would lose one of its only open green spaces that is used extensively. It was indicated by a workshop participant that 600+ people used the facilities each week and that if the site was approved for a Hub then a replacement was vital to this community.

Q1. What would be the advantages and disadvantages of providing Horsham North with a Children's Hub?

Advantages	Disadvantages
Pride of place, renew pride in Horsham North	Centralising services loses connectivity of individuals with their neighbourhood
Attract people and services into the community	Size – focus could be lost, could become uninviting
One stop 'central' shop of services and support, combined facilities/services	Repeating other services from other parts of the community
Potential to incorporate GWM Water into the development site	Little opportunity for expansion around proposed site (Dudley Cornell Park)
Would provide a facility for whole of Horsham	Is a new school needed – who will go? Will it change people view of Horsham North School
Enables a range of services to work together for families benefit instead of segregated services	If attached to Dept. of Education there will be rules and regulations restricting services offered at hub, i.e. smoking areas, mix of adult vs. child ratio
Provide better infrastructure to Horsham North	Could be difficult to navigate services
Bring business to the area	Proposed location (Dudley Cornell Park)
Integrated service delivery	What about community members without kids?
May encourage increased enrolment at school	Will it limit future investment in Horsham North? Horsham North seen as getting enough help – no more future dollars
New development to catalyse other new development	Transport to the hub when there is already difficulties in cross area movement
Link west and east Horsham North	Security

www.placepartners.com.au

Dudley Cornell park is central - good location	Lack of accessibility in and out of the area	
State of the art facilities and children's service	Negative judgement from the wider Horsham community – it may fail because of broader community perception of the area	
Staff support/monitoring development	Will need massive \$ investment to achieve goal which is not currently available in Horsham	
Allow succession planning for staff	Intrusion on neighbours lifestyle	
Welcoming, comfortable meeting place	Loss of the second oval at Dudley Cornell Park	
Community focus for care and education	Farmland to north outskirts is not central and not on a main road	
Allow a feeling of belonging and safety	Do residents even want a hub? Or do they perceive this to be a need and/or relevant	
Place for connection to happen	Loss of oval would impact greatly on physical activity opportunities for residents	
Creates a destination within the precinct	Loss of sporting facilities	
New focus, new facility, new ideas	Bigger isn't better	
Chance to restart/rebuild	If community doesn't engage – may be a white elephant	
A sense of their own community	May not meet all needs – some may feel disconnected	
Encourage people in their own area – empower them	May work better to have several smaller venues in the community	
Has potential to be a true community hub if it caters to all sectors of the community and combines shops and jobs	Perception of centralised control	
Will improve access to services for Horsham North residents	Prime opportunities for vandals	
Involves all sectors of the community – a venue for parents, youth and meetings – all ages	Proposed location is going to detract from aesthetics and eliminate recreation opportunities	
Ability to centralise access	Accessibility and use by Greater Horsham	
"Whole of family" involvement		
Inclusiveness		

Additionally the following suggestions and opportunities were offered:

- The hub needs to offer a broader scope of services
- It should have sensitive design
- It should make referrals easy allowing early intervention
- Farmland opposite Police Paddock is a Greenfield site and cheaper to buy
- Needs to be on a main thoroughfare
- Needs allied health services OT, speech, Podiatry, Community Health, Family Counsellor, Financial Counsellor, Support agencies
- Could demonstrate sustainable design and living
- Could combine school and maternal health all in the same place specialist health
- Just build on/improve what we have
- Upgrade the existing school and co-locate the kindy, maternal and child health with it
- Build a community hall or commercial centre on Greenfield sites (rather than existing)

Q2. Is there another facility or other services the community would VALUE more? NEEDS more?

Value	Needs
New kindergarten, primary school and MCH and children's services, after school care	Horsham North to be recognised as part of Horsham
Tutoring for homework	Service providers need: accessibility, connectedness, safety and comfort
2 sports ovals	New kindergarten on same site as school, providing a seamless support network
Connections, even if in a different/separate location	Visiting specialists with equipped rooms
Skate facilities/Youth facilities – link to a new playground	Big hall
Informal training/education	Big kitchen
Joint use/multi-use facilities	Two facilities?
Funding opportunities	Up to 5yrs, 5yrs +
Functionality	multi-purpose spaces and health services
School used at night for other activities	Children/teenage > adult
Needs good design	
Business/shopping facilities	Teleconferencing facilities
Super store for buying food	A name?
Early education	
Mentoring in education	

Table 17: Stakeholder Workshop: Facilities the community would value and need more than a Children's Hub

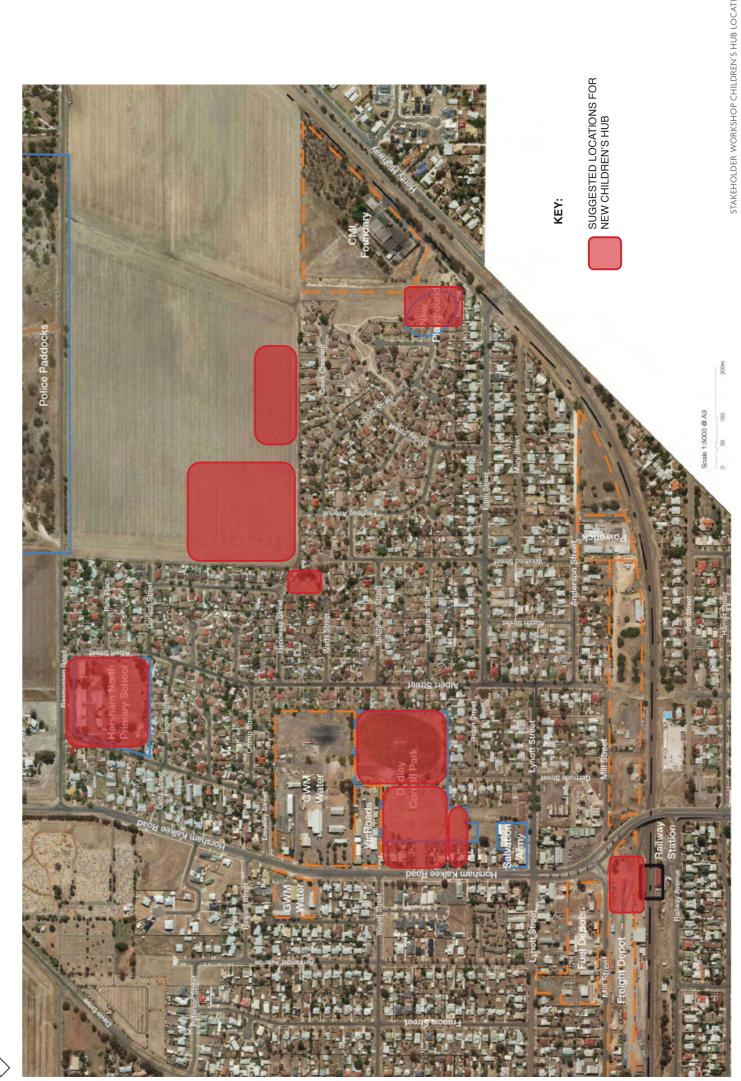
Q3. Where would this Children's Hub be best located? Where and why?

The participants were provided with an aerial map of the site and asked to provide suggestions for alternative sites for the proposed Children's Hub.

The following aerial photo has shown the sites indicated as alternatives. There was very little response to this question with only a few of the participants marking up the worksheet provided.

www.placepartners.com.au

76 Adelaide Street Woollahra NSW 2025 Australia Tel +61 (2) 9386 1463 ABN 97 134 359 372 CHILDREN'S HUB IN HORSHAM NORTH? ∢ ABOUT... S TELL



2.2 Residents Workshop

Part Two of the Residents workshop focused specifically on the proposed Children's Hub. Questions posed to the group included:

- 1. What would be the advantages and disadvantages of providing Horsham North with a Children's Hub?
- 2. Is there another facility or other services the community would VALUE more? NEEDS more?
- 3. If Horsham North does get a children's hub, what do you think it should be like? What are some words to describe this place?

Q1. What would be the advantages and disadvantages of providing Horsham North with a Children's Hub?

Table 18: Resident's Workshop: Advantages and Disadvantages of Children's Hub in Horsham North
--

Advantages	Disadvantages
A children's service in one are	Size
Places to outsource other agencies	Losing the pretty oval (at Dudley Cornell Park)
Accessibility	The hub would be landlocked (at Dudley Cornell Park)
Youth groups and counsellors	No disadvantages
Integrating families and everyone together	
More job prospects	
A good way for families to communicate more	
More jobs for Horsham North people who don't have jobs	
Need all services for children	
- out of school care	
- nurse	
- play group	
- child care	
- kindy	
 young parent support 	

It was also noted by one workshop attendee "people don't have to go to Horsham North to get something for kids to do."

Q2. Is there another facility or other services the community would VALUE more? NEEDS more?

Table 19: Resident's Workshop: Facilities the community would value and need more than a Children's Hub

Needs	Wants
Transport	Transport
Health (medical centre)	Skate Park
Elderly support	Swimming pool
Early childhood support (parenting education)	Affordable services
Preventative services (Drug and alcohol)	General sporting facilities
Education services and initiatives	
Truant officers	
Street lighting	

Q3. If Horsham North does get a children's hub, what do you think it should be like? What are some words to describe this place?

The community really responded to this question and could easily describe what the Children's Hub could be like. Interestingly, they appeared to find this question easier to respond to than the question asking what the whole of Horsham North could be like in the future.

The following words and phrases were used to describe the workshop participants' ideal Children's Hub:

Table 20: Resident's Workshop: Descriptive words of the ideal Children's Hub

Fresh	Gives you a sense of pride	Well designed (re. acoustics/sound proofing for neighbours)
Bright	Centralised	Ultra modern
Welcoming	Accessible	Sky's the limit
Child friendly	Open to all (integrating whole of community)	Long term development of infrastructure
Enjoyed by all	Representative of community spirit	Budget/Environmentally conscious
Free/cheap services	BBQ's	

2.3 Business Workshop

The proposed Children's Hub was raised at the end of the Business Workshop and the participants were asked: How will a Children's Hub help the economic situation in Horsham North? What are the business co-location opportunities?

Conversation around the co-location potential of the proposed Children's Hub suggested that the drawcard for the Hub is the community services available. This should be enough to leverage other services and business opportunities.

Additional suggested business opportunities included:

- Café
- Newsagency
- Library
- Skate board park
- Play centre
- Markets

www.placepartners.com.au

www.placepartners.com.au

76 Adelaide Street Woollahra NSW 2025 Australia Tel +61 (2) 0386 1463 ABN 07 134 350 372

2.4 Mother's Workshop

A very general discussion about the proposed Children's Hub flowed with discussion on ideas for: what it should and shouldn't be, what it could be like and what services could be available. The idea of a Community Hub, rather than a specific Children's Hub, was accepted very enthusiastically. It was believed this should be a community facility for all.

Very realistic comments were added about utilising existing service locations and providing a network of different community facilities that might cater for different needs. This would be of benefit in keeping some services away from a Children's Hub, such as drug and alcohol support. Likewise a specific clinic for young adults could be co-located with a Community Hub but not a Children's Hub.

It was suggested that a youth park could be incorporated into a Children's Hub, alongside other activities. to being youth in to show the younger kids what they do, and allow interaction across the age ranges. This could involve a skate park, which has the double benefit of the natural surveillance from the parents in and around the adjacent Children's Hub.

When asked what kinds of things they would like to do there, the mothers responded with the following activities:

- Spaces for meetings: groups, sporting team meetings etc •
- Café •
- Internet •
- Play group
- Library -magazines, newspapers etc
- Community art space
- Public art
- Yoga

The group were also asked what it should feel and look like:

Table 21: Mother's Workshop: How the Children's Hub should feel and look

Feel like?	Look like?
Warm	Spunky
Friendly	Nice architecture
Welcoming	Clean
Non threatening	Reflect the Wimmera (see Wimmera Primary School)
Supported	Environmentally friendly
Loved	In tune with the natural environment (See Goolum Goolum building)
Making connections	Shade trees, more green spaces
Not forgotten (maintained)	Use landmarks local to the region
	Silos, Windmills, tractors
	More flow, signs, connections

2.5 Supported Playgroup Survey

The Horsham North Supported Playgroup is part of the Playgroup Victoria's Supported Playgroup Initiative (SPPI) directed by the Victorian Government. The aim of this initiative is to provide parent and playgroups around the state to meet the needs of children and families who might otherwise miss out. It allows parents opportunities to meet and socialize and build a support and learning network, as well as allowing babies and toddlers socializing opportunities for their own development needs.

A short survey was conducted at the Horsham North Playgroup on two separate occasions by HCAC staff, as part of this engagement process, on 15th March and 12th April 2010. A total of 2 hrs were spent surveying parents and 8 surveys were completed. It aimed to get feedback and ideas for the proposed Children's Hub from parents who already use support community, early childhood facilities. The following questions were asked in the survey:

- 1. Do you think that Horsham North needs a center catering specifically for early childhood services? Why/why not?
- 2. Is there another type of facility or service you think the community would appreciate or use more?
- 3. If Horsham North does get a Children's Hub, what do you think it should be like? What would it look like, feel like, who should be there?
- 4. What kinds of services would you need at the Children's Hub?

While the idea of a Children's Hub was generally very well supported as a one stop shop of early childhood support, services and facilities, it has become clear through talking about this idea that opinions are divided. It has been suggested that the services already available are not hard to access at the moment, and that with additional maintenance and support the existing facilities could actually be better utilised. The co-location of services is greatly desired for easy access, however, it appears that the idea of the hub as bringing more services to Horsham North and giving people more choice for their children and themselves, is actually more important than what services are found there.

The following answers and ideas were generated from the survey questions:

Q1. Do you think that Horsham North needs a center catering specifically for early childhood services? Why/why not?

- Undecided it might be good
- It should not be located on a busy road
- People may stay with the same service if it is based at the same place
- Yes, so everything is together a one stop shop
- · Having the kinder near/with the school will make the transition between easier
- A 3 yr old kinder is still an important service
- · Yes all early childhood services are required
- Shared play facilities
- Shared utilities and maintenance costs (water, power etc)
- The shared services should only support early learning
- Better to have all services in one area, to allow children drop off and doctors visits etc

www.placepartners.com.au

Q2. Is there another type of facility or service you think the community would appreciate or use more?

- Would support a playgroup, the same as we have now
- All of the ideas are good
- Shared doctor and medical facilities, visiting doctor services
- Maternal child and health services/nurses is a more important service for this community

Q3. If Horsham North does get a Children's Hub, what do you think it should be like? What would it look like, feel like, who should be there?

- Playgroup
- Immunisations and medical services
- School holiday activities
- A bigger facility should reduce waiting lists
- A community kitchen could educate about food and allergies and other food health issues with cooking classes and community breakfasts
- It needs size and age appropriate play and toilet facilities
- A Neighbourhood House
- Ensure that activities do not clash with each other e.g. a 4 yr old kinder need to work in with other providers
- · Too many options could be overwhelming
- Room for the Hub to expand is important
- Both the outdoor play spaces and buildings should be enclosed
- The new playgroup should be modelled off the old one
- · There should be different age group areas, and each age group should be catered for

Q4. What kinds of services would you need at the Children's Hub?

- · Not interested in having kids 'hanging around' unsupervised we need more structured events
- "The more services the better!"
- The following services were regarded as very important to be accessed at the Children's Hub:
 - After school care
 Mentoring programs
- Primary School

- Kindergarten

- After school tutors Art Gallery
- Music classes Public Library branch

Additional suggestions:

- A fathers group
- Toy library
- Separate a skate park from early childhood centre the older kids are too rough
- · Get unemployed parents to do work for the hub, such as equipment making
- Note that 298 already caters for sporting needs
- · It is actually not hard to access services currently

Part C Appendix

- 1. Workshop Agendas
- 2. Salvation Army Survey
- 3. Children's Hub Supported Playgroup Survey





Horsham North Urban Design Framework Stakeholder Workshop Extension – Children's Hub

Workshop Agenda

Monday 29 March, 4.40 – 5.15pm

Purpose: To assess interest in and high level ideas for Children's Hub development

Attendees: VicRoads, VicTrack, Dept Transport, Dept Health, Dept Human Services, DSE, Rural Ambulance, Wimmera Uniting Care, salvation Army, additional TBC

Location: Salvation Army meeting room, Horsham North

Facilitation: Place Partners

4.40pm	Overview of Children's Hub Project	HRCC
4.45pm	Question: What would be the advantages and disadvantages of providing Horsham North with a Children's Hub?	PP
	Each participant to write down their 3 top advantages and disadvantages on coloured post-it notes (provided) and stick to wall with like advantages and disadvantages	
	Share themes + open discussion	
5.00pm	Group discussion:	PP
	Is there another facility or other services the community would VALUE more?	
	Are there other facilities or services the community NEEDS more?	
5.10pm	Small group work:	PP
	Where would this Children's Hub be best located? Where and why?	
	Locate on the aerial map your preferred locations and tell us why.	
5.15pm	Close	PP





Horsham North Urban Design Framework - Residents Workshop

Workshop Agenda

Monday 29th March, 6.00pm – 8.00pm

the Urban Design Framework

Secondary Purpose: To assess interest in and high level ideas for Children's Hub development

Location: Salvation Army meeting room, Horsham North Facilitation: Place Partners

6.00pm	Welcome	HRCC
6.03pm	Welcome and Introduction	PP
	Rules of the meeting	
6.05pm	Introduction to the Urban Design Framework	SJB
6.10pm	Question: What are the issues and opportunities facing Horsham North now?	PP
	Group work:	All
	In groups of 3-4 discuss and fill in the worksheet provided with your top 3 issues and opportunities.	
	One representative from each group to scribe, one to share with group	
6.40pm	Question: Tell us about Horsham North?	All
	Group work:	
	Using the Worksheet with pens and stickers, tell us about Horsham Nth now. Where are the good places, bad places, what should change, what should not change etc	
7.10pm	Horsham North's Ideal character	PP
	Question: How would you describe Horsham North as it is now and how you would like to see it in the future?	All
	Group exercise:	
	 If Horsham North was a person – how would you describe him/her? Now? In the future? 	
	2. If Horsham North was a famous person – how would you describe him/her?	
7.30pm	Overview of Children's Hub Project	HRCC
7.35pm	Group discussion:	PP
-	Question: Do you think that Horsham North needs a centre catering specifically for early childhood services? Show of hands	

www.placepartners.com.au

76 Adelaide Street Woollahra NSW 2025 Australia Tel +61 (2) 9386 1463 ABN 97 134 359 372

www.placepartners.com.au

76 Adelaide Street Woollahra NSW 2025 Australia Tel +61 (2) 9386 1463 ABN 97 134 359 372

Primary Purpose: To identify key issues and opportunities within the built and natural environment that influence community capacity, cohesion and connectivity that will influence

	Question: What would be the advantages and disadvantages of providing Horsham North with a Children's Hub?	
	Each participant to write down their 3 top advantages and disadvantages on the coloured post-it notes provided and stick to wall with like advantages and disadvantages	
	Share themes + open discussion	
7.45pm	Group discussion:	PP
	Is there another facility or other services the community would VALUE more?	
	Are there other facilities or services the community NEEDS more?	
7.55pm	Group discussion:	PP
	If Horsham North does get a children's hub, what do you think it should be like?	
	What are some words to describe this place?	
	What sorts of things would we find there?	
8.00pm	Close	PP

This meeting is intended to be a constructive and collaborative dialogue that helps interested members of the public to better understand the Horsham North Urban Design Framework (UDF) development process and to provide meaningful feedback so that the UDF reflects what you, the community wants for Horsham North. This Framework will become the key strategic document that will guide improvements to Horsham North across a range of areas, such as road planning, streetscape, community facilities and public housing.

Remember, no decisions will be made tonight! This workshop is about information sharing, interaction, and feedback that will lead to the UDF clearly addressing the community needs and desires for Horsham North's future.

Meeting rules:

- 1. Differing perspectives about issues and approaches are valuable to hear and will be regarded as problems to be solved rather than as battles to be won.
- 2. Please separate the people from the problems.
- 3. Please do not speak over another participant you will be heard at some point in the workshop.
- 4. Please do not shout or raise your voice in anger or to get your point across we are all here to find solutions.
- 5. Please stay focused on the task at hand and share airtime with others ensure that every participant has the opportunity to speak.
- 6. Focus on the future, instead of getting stuck in the past.
- 7. Understand that the facilitator has a responsibility to keep the meeting on time. The amount of time for discussion for any one item may need to be limited.
- 8. Be a good listener listening does not require agreement.
- 9. Commit to adhering to these few small ground rules.
- 10. Enjoy yourself and let us find out about Horsham North!





Horsham North Urban Design Framework **Business Workshop**

Workshop Agenda

Tuesday 30 March, 7.45am - 9.15am

Framework

Attendees: Small business owners, Horsham Development Association etc Location: Salvation Army meeting room, Horsham North Facilitation: Place Partners

7.45am	Welcome and Introduction to the Urban Design Framework	HRCC
7.47am	Introduction	Spade
7.50am	Question: What are the issues and opportunities generally facing Horsham North now?	PP All
	Each participant to write down their 3 top issues and opportunities on the coloured post-it notes provided and stick to wall with like issues/opportunities	
	Share: Individual introductions and priority issue	
8.20am	Business Challenges	PP
	Question: What are the challenges of doing business in Horsham North and why?	All
	Each participant to write down their answers on the worksheet provided	
	Share	
8.30am	Business Opportunities	PP
	Question: What are the opportunities for business in Horsham North and why?	All
	Each participant to write down their answers on the worksheet provided	
	Share	
8.50am	Redevelopment Opportunities – Public and Private Realm	PP
	Question: How could the UDF help business development in Horsham North?	All
	Each participant to write down their answers on the worksheet provided	
	Share	
9.05am	Children's Hub	PP
	Question: How will a Children's Hub help the economic situation in Horsham North? What are the business co-location opportunities?	All
	Group discussion	
9.15am	Summing up what this all means to the Urban Design Framework	SJB
	Close	







Primary Purpose: To identify key issues and opportunities within the built and natural environment that influence community capacity, cohesion and connectivity that will influence the Urban Design



PLACE PARTNERS Place Making Consultancy

Horsham North Urban Design Framework

Mothers Workshop Agenda

Tuesday 30 March, 10.00-11.30am

Primary Purpose: To identify key issues and opportunities within the built and natural environment that influence community capacity, cohesion and connectivity that will influence the Urban Design Framework

Secondary Purpose: To assess interest and high level ideas for Children's Hub development

Attendees: 6-8 Local Mothers Location: 15 Edith St Hair Salon Facilitation: Place Partners

10.00am	Welcome	PP/HRCC
10.05am	Image exercise:	PP
	Choose one or more images that describe to you the best future for Horsham North	All
	Share	
10.20am	Horsham's Ideal character	PP
	Question: How would you describe Horsham North as it is now and how you would	All
	like to see it in the future?	7.01
	Group exercise:	
	1. If Horsham North was a person – how would you describe him/her? Now?	
	In the future?	
	2. If Horsham North was a famous person – how would you describe him/her?	
10.35am	Question: What are the issues and opportunities facing Horsham North now?	PP
	In pairs, discuss your ideas	All
	Share	
10.55pm	Question: Tell us about Horsham North?	All
	Group work:	
	Using the Worksheet, tell us about Horsham Nth now. Where are the good places,	
	bad places, what should change, what should not, which ways you travel through etc	
11.20am	Question: What can you do in Horsham North now? What would you like to be able	PP
	to do in the future?	All
11.30am	Overview of Children's Hub Project	PP/HRCC
11.35am	Group discussion:	PP
	Do you think that Horsham North needs a centre catering specifically for early	
	childhood services?	
11.40am	Why/Why not? What are the advantages and disadvantages? Group discussion:	PP
11.40am		
	Is there another facility or other services the community would VALUE more?	
	Are there other facilities or services the community NEEDS more?	
11.45am	Group discussion:	PP
	If Horsham North does get a children's hub, what do you think it should be like?	
11.50am	Group discussion:	PP
10.00	What kind of services would you need at the children's hub?	
12.00pm	Close	PP

www.placepartners.com.au

76 Adelaide Street Woollahra NSW 2025 Australia Tel +61 (2) 9386 1463 ABN 97 134 359 372 Horsham North Urban Design Framework Salvo's Lunchtime Short Survey Tuesday 30th March 2010



About you (circle):	ma
Age (circle)	0-
	56
What are the best things about	W
Horsham North right now?	H
What sorts of things can you do in	W
Horsham North now?	N
Where are your favourite places in	W
Where are your favourite places in Horsham North? Why?	1
Where are your favourite places in Horsham North? Why?	W He
	1
	H
	H
Horsham North? Why?	H(
Horsham North? Why?	H(
Horsham North? Why?	Ho
Horsham North? Why? Any other ideas about how to make Horsham North	H(
Horsham North? Why?	Ha h bei
Horsham North? Why? Any other ideas about how to make Horsham North	H(
Horsham North? Why?	He H
Horsham North? Why?	H(
Horsham North? Why?	H(
Horsham North? Why?	H(
Horsham North? Why?	
Horsham North? Why? Any other ideas about how to make Horsham North	He H
Horsham North? Why?	He H
Horsham North? Why?	He H



ale	female			
15 6-75	15-18 76+	19-25	26-45	46-55
/hat are	e the wor s	st things a	lbout	
orsharr	n North rig	ht now?		
			• • • • • • • • • • • • • • • • • • • •	•••••

Vhat would you like to be able to do in Horsham lorth in the future?

																																																												• •	
																																																												• •	
																																																												• •	
•	•	•	•	•	•	•	• •	• •	• •	•	•	•	-	• •	 •	•	•	•	•	• •	• •	•	•	•	•	•	•	• •	• •	 •	•	•	•	• •	• •	•	•	•	•	• •	• •	•	•	•	• •	•	•	• •	• •	•	•	• •	•	•	•	• •	•	•	•	• •	•
•	•		•	•	•	•	• •	• •	• •	•	•	•	•	• •		•	•	•	•	• •	• •	•	•	•	•	•		• •	• •	 •	•	•	•	• •	• •		•	•	•	• •	• •	•	•	•		•	•	• •	• •	•	•	• •	•	•	•	• •	•	•	•	• •	•
	•						• •				•		•				•	•		• •				•	•	•		• •						• •				•	•			•		•			•	• •			•				•						
	•																	•		• •						•		• •						• •					•									•													
																																																•													

Vhat places don't you like going to in lorsham North? Why?

-	• •		•	-	• •		•	• •					• •	 		•	•				•	•	-			•	• •			•	 	•	•	• •		•		•			-					•	•		
																																																• •	
																																																• •	
	• •		•		• •			• •				• •	• •	 			•										• •			•	 		•	• •		•					•								
•	• •		•	•	• •	 •	•	• •		•	•	• •	• •	 	•	•	•	• •	 •	•	•	•	•		•	•	• •		•	-	 	•	•	• •	 •	•	 •		• •	•	•	• •	•	• •	• •	•	•	• •	

etter for the community?

•	• •	•	•	• •	•	•	• •	•	•	• •	•	•	• •	•	•	•	• •	•	•	•	• •	•	•	•	• •	• •	•	•	• •	•	•	• •	•••	•	• •	•	•	• •	• •	•	• •	•	• •	• •	•	• •	•	• •	•	• •	• •	•	• •	• •	•
-	• •	•	•	• •	•	•	• •	•	•	• •	•	•	• •	•	•	•	• •	•	•	•	• •	•	•	•	• •	• •	•	•	• •	• •	•	• •	• •	•	• •	• •	•	• •	• •	•	• •	•	• •	• •	•	• •	•	• •	•	• •	• •	•	• •	• •	•
-	• •	•	•	• •	•	•	• •	•	•	• •	•	•	• •	• •	•	•	• •	•	•	•	• •	•	•	•	• •	• •	•	•	• •	• •	•	• •	• •	•	• •	• •	•	•	• •	•	• •	•	• •	• •	•	• •	•	• •	•	• •	• •	•	• •	• •	•
									•											•					• •							• •			• •			•					• •					• •		• •			• •		
•																																																							
•	• •	•	•	• •	•	•	• •	•	•	• •	•	•	• •	•	•	•	• •	•	•	•	• •	•	•	•	• •	• •	•	•	• •	• •	•	• •	• •	•	• •	• •	•	• •	• •	•	• •	•	• •	• •	•	• •	•	• •	•	• •	• •	•	• •	•	•
	• •	•	•	• •	•	•	• •	•	•	• •	•	•	• •	•	•	•	• •	•	•	•	• •	•	•	•	• •	• •	•	•	• •	• •	•	• •	• •	•	• •	• •	•	•	• •	•	• •	•	• •	• •	•	• •	•	• •	•	• •	• •	•	• •	• •	•
•		•	•			•		•	•			•			•	•			•	•			•	•	• •		•	•		• •	•	• •		•	• •		•	•		•		•	• •	• •	•	• •	•	• •	•	• •			• •	• •	•

Horsham North Urban Design Framework



Proposed Children's Hub

Background: Horsham Rural City Council is proposing an educational and community facility to benefit all of the Horsham North community. This facility aims to provide a range of services, educational facilities and community infrastructure in the one place, providing families with a 'one-stop-shop' of services to improve learning, health, development and wellbeing of their young children.

Please give us your feedback and ideas for this proposed project, by filling in the survey below.

Q1. Do you think that Horsham North needs a centre catering specifically for early childhood services?

Why/Why not?

Q2.	Is there another type of facility or another service you think the community would appreciate and
	use more?

On a scale of 1-5, 1 being **not important** at all and 5 being **very important**, how would you rate the following list of community facilities?

	1	2	3	4	5	1	2	3	4	5
Children's Hub					Community meeting/function hall					
Aged care facilities					Community Theatre					
Sports and Recreation centre					Art Gallery					
Youth Centre					Open public spaces					

Any other suggestions or ideas for a community facility?

Q3. If Horsham North does get a children's hub, what do you think it should be like?

What would it look like? What would it feel like when you go there? Who should be there?

Q4.	What kind of services would you need at the
	On a scale of 1-5, 1 being not important at a
	the following list of community facilities and a

	1	2	3	4	5	1 2 3 4 5
Kindergarten						Art Gallery
Primary School						Art classes
After school care						Mentoring/Big Buddy programs
Childrens Health Clinic						After school tutors
Early childhood disability support						Music classes
Parks						Sports and Recreation Centre
Skate Park						Public library branch

Any other suggestions or ideas for what you want at the Children's Hub?

hat do you think it should be like?

children's hub? all and 5 being **very important**, how would you rate

activities that could happen there?